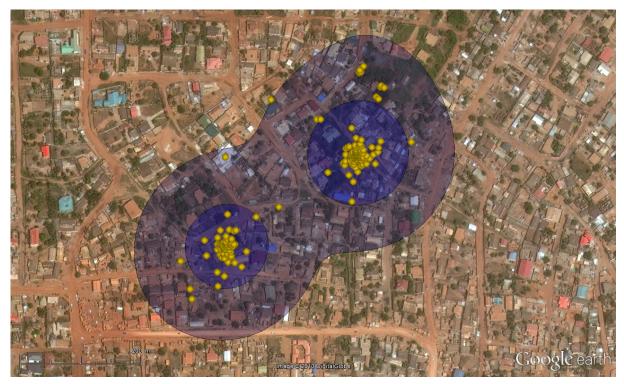
Figure S3: Examples of space use of *Eidolon helvum.* Yellow dots: GPS-points, pale blue: foraging areas (95 % UD), dark blue: core areas (50 % UD). Map data © 2013 Google and DigitalGlobe / GeoEye.

Wet season (note that foraging sites are mostly located in (sub-) urban areas)

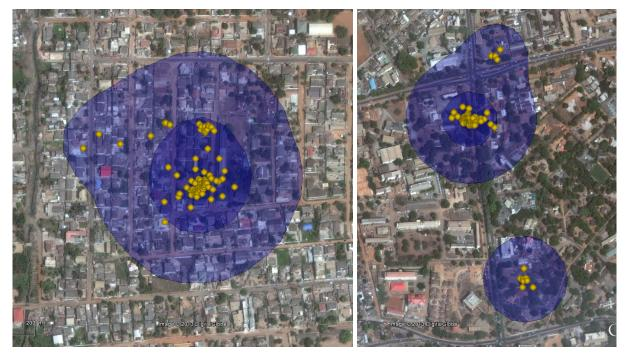


Bat #1088:

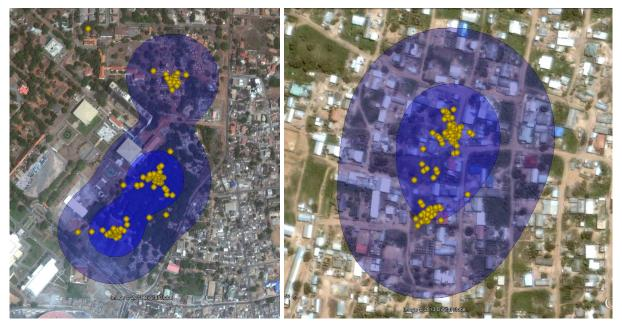
Bat #1078 overview:



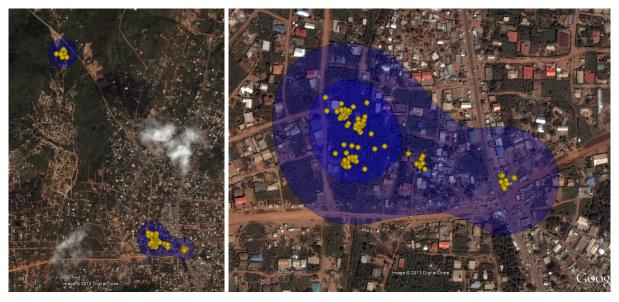
Bat #1078 detail:



Bat #1080 (left) and #1081 (right):




Bat #1084 overview (left) and detail (right):



Bat #1078 overview:



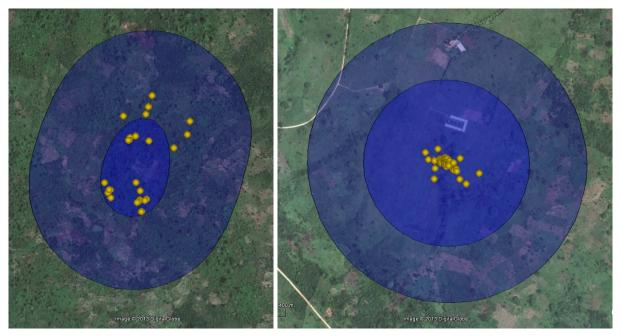
Bat #1078 detail:



Bat #1620 overview:



Bat #1620 detail (left: west, right: east):



Bat #1626:

