

Citation: Royer A, Montuire S, Legendre S, Discamps E, Jeannet M, Lécuyer C (2016) Investigating the Influence of Climate Changes on Rodent Communities at a Regional-Scale (MIS 1-3, Southwestern France). PLoS ONE 11(1): e0145600. doi:10.1371/journal.pone.0145600

Editor: Matthew C. Mihlbachler, NYIT College of Osteopathic Medicine, UNITED STATES

Received: April 23, 2015

Accepted: December 7, 2015

Published: January 20, 2016

Copyright: © 2016 Royer et al. This is an open access article distributed under the terms of the <u>Creative Commons Attribution License</u>, which permits unrestricted use, distribution, and reproduction in any medium, provided the original author and source are credited.

Data Availability Statement: All relevant data are within the paper and its Supporting Information files.

Funding: This work was supported by funding from Conseil Général du département de la Charente (CG16). The funders had no role in study design, data collection and analysis, decision to publish, or preparation of the manuscript.

Competing Interests: The authors have declared that no competing interests exist.

RESEARCH ARTICLE

Investigating the Influence of Climate Changes on Rodent Communities at a Regional-Scale (MIS 1-3, Southwestern France)

Aurélien Royer^{1,2}*, Sophie Montuire^{3,6}, Serge Legendre², Emmanuel Discamps^{1,4}, Marcel Jeannet⁵, Christophe Lécuyer^{2,7}

1 Université de Bordeaux, CNRS, MCC, PACEA, UMR 5199 F—33615 Pessac, France, 2 Université Lyon 1 et Ecole Normale Supérieure de Lyon, Laboratoire de Géologie de Lyon, UMR CNRS 5276, 69622 Villeurbanne, France, 3 Université de Bourgogne, Biogéosciences, UMR CNRS 6282, 6 Boulevard Gabriel, 21000 Dijon, France, 4 University of Bergen, AHKR Institute, Øysteinsgate 1, PO Box 7805, N-5020 Bergen, Norway, 5 Aix Marseille Université, LAMPEA, UMR CNRS 7269, MMSH, 5 rue du Château de l'Horloge, BP 647, 13094 Aix-en-Provence cedex 2, France, 6 Ecole Pratique des Hautes Etudes, Laboratoire EPHE PALEVO, 21000 Dijon, France, 7 Institut Universitaire de France, Paris, France

* aurelien_royer@hotmail.com

Abstract

Terrestrial ecosystems have continuously evolved throughout the Late Pleistocene and the Holocene, deeply affected by both progressive environmental and climatic modifications, as well as by abrupt and large climatic changes such as the Heinrich or Dansgaard-Oeschger events. Yet, the impacts of these different events on terrestrial mammalian communities are poorly known, as is the role played by potential refugia on geographical species distributions. This study examines community changes in rodents of southwestern France between 50 and 10 ky BP by integrating 94 dated faunal assemblages coming from 37 archaeological sites. This work reveals that faunal distributions were modified in response to abrupt and brief climatic events, such as Heinrich events, without actually modifying the rodent community on a regional scale. However, the succession of events which operated between the Late Pleistocene and the Holocene gradually led to establishing a new rodent community at the regional scale, with intermediate communities occurring between the Bølling and the Allerød.

Introduction

Over the last glacial period (115.0 to 11.7 ky BP) climates have regularly oscillated, varying from mild periods called Greenland Interstadials (GI) to cold periods called Greenland Stadials (GS), as well as to arid and cold periods such as Heinrich events. These climatic oscillations were imprinted in the Greenland ice-core records, allowing the estimation of duration of these climatic stages to be between 500 and 2,000 years [1]. The shifts between cold and warm phases were fast, with most of the climatic change being accomplished within 10 to 200 years, and are characterized by mean annual temperature changes comprised between 8 and 15°C in

Greenland [1,2,3]. These climatic oscillations have been recorded in a large range of marine and terrestrial environments worldwide. They have deeply influenced the mid-latitude terrestrial ecosystems, as suggested by the observed variations of pollen assemblages from marine and terrestrial continuous deposits [4,5,6,7,8]. These changes would probably also have deeply influenced faunal communities and hominid populations. Unfortunately, the responses of mammal communities to these events are poorly known as the discontinuous nature of continental deposits and their frequent lack of a faunal content of biostratigraphic interest frequently generates datasets of poor temporal resolution that preclude adequate reconstructions and inter-proxy comparisons.

The aim of this paper is to investigate the evolution of small mammal communities from southwestern France between 50 and 10 ky BP, by integrating both biotic and abiotic (geographical) factors that shaped their structures. Southwestern France was exposed to successive climatic events as recorded in speleothems, floral, and faunal assemblages [6,9,10,11,12]. Geographically this region is a well-defined basin characterized by an abundance of archaeological sequences rich in faunal remains. This continental area, located at the western end of Europe, is limited westward by the Atlantic Ocean, southward by the Pyrenean Mountains, and northeastward by the Massif Central Mountains. These physical boundaries (albeit permeable) influenced the patterns of faunal evolution, especially the capacity of species to migrate or to mix with allochthonous populations. Rodent associations are widely used to reconstruct Quaternary climates and their environments at both the local (e.g. [13,14,15,16]) and regional scales (e.g. [17,18,19]), because it is generally considered that their small size, their high rates of reproduction, their restricted habitat, and their absence of migratory behavior make them reliable indicators of environmental changes [14,20,21,22,23]. Interestingly, this region has a long tradition of archaeological and palaeontological investigation and curation of faunal remains in museums since the middle of the XIXth century, which led to many studies of small mammal fossils (e.g. [24,25,26,27,28,29,30,31,32,33,34,35]). This paper focuses on impacts of climatic changes on the evolution and dynamics of rodent communities at both local and regional scales of analysis, thus offering the possibility of investigating climatic and ecological processes that contributed to structure the past and present communities.

Materials and Methods

Ethics Statement

No permits were required for the described study, which complied with all relevant regulations. The largest part of the dataset comes from previously published analyses of rodent remains. Only data from two sites are still unpublished. Data from these site were collected by the first author (A.R.) and are accessible in his PhD thesis [36]. The information for all sites and previously published work is detailed in <u>Table 1</u> and the supplementary tables with each site's location displayed in Fig 1. The collection of the samples was approved by the directors of archaeological excavations. The remains (n>400,000) are classified by location and archaeological stratigraphy and are deposited in the University of Bordeaux, but there are no ID numbers. They are in good condition and are associated with all information needed in order to be published, retrieved and/or analyzed by others. Collection sites are both public and private. We also confirm that we had permits for the work associated with the doctoral thesis.

Database and faunal list

Southwestern France is currently structured by a diversity of landforms, stream networks, and microclimates responsible for local variations in extant small mammal communities. On a regional scale, the rodent community is relatively homogeneous. The main differences are the

PLOS | ONE

| e | | | | | | | | | | | | | sı | sn | silt | sn | еu | References | INM |
|---------------------------------|--|--------------------|--|---|---|--|--|---|--|---|---|---|---|------------------|---|---|-----------------|--|----------------|
| яіs | stinu oinqergitert2 | sumonoseo sutorsiM | siteange-silevne sutonoiM | Nicrotus gregalis | Microtus (.T) subterraneus | sutstsoomioeboub (.T) sutoroiM | | | | eilevin eymonoidð | - euidinqma alooivnA | subiqes elosiviA | uoitevlys sum a boq A | nion∋ng avender | 3 silə | Cricetus cricet | ilutəd stricic | | |
| Present-day | | 0 | - | 0 | 0 | | | | | - | - | - | - | - | - | 0 | 0 | [37] | |
| | က | - | - | 0 | 0 | | | | | | - | 0 | - | 0 | 0 | 0 | 0 | 38 | 10 |
| | 4 | - | - | 0 | 0 | | | 0 | 0 | | - | 0 | - | 0 | 0 | 0 | 0 | 38 | 301 |
| | 5 | - | - | 0 | 0 | 0 | | 0 | 0 | | - | 0 | - | 0 | 0 | 0 | 0 | [38] | 378 |
| Dufaure | 9 | - | - | 0 | 0 | | | 0 | 0 | | - | 0 | - | 0 | 0 | 0 | 0 | [38] | 78 |
| La grotte Duruthy | C3 | 0 | - | 0 | 0 | | | 0 | 0 | | - | 0 | - | 0 | 0 | 0 | 0 | 28 | 5 |
| La grotte Duruthy | C4 | 0 | - | 0 | 0 | | | 0 | 0 | | - | 0 | 0 | 0 | 0 | 0 | 0 | 28 | ю |
| La grotte Duruthy | C5 | - | - | 0 | 0 | | | 0 | 0 | | - | 0 | 0 | 0 | 0 | 0 | 0 | [28] | 5 |
| Bourrouilla | b2 | - | - | 0 | - | | | 0 | 0 | | - | - | 0 | 0 | 0 | 0 | 0 | [39] | 132 |
| Bourrouilla | b3 | 0 | - | 0 | - | | | 0 | 0 | | - | 0 | 0 | 0 | 0 | 0 | 0 | 39 | 82 |
| Bourrouilla | С | - | - | 0 | ÷ | | | 0 | | | - | 0 | 0 | 0 | 0 | 0 | 0 | [39] | 104 |
| | Late Magdalenian | - | - | 0 | 0 | | | | | | - | 0 | 0 | 0 | 0 | 0 | 0 | [28] | 8 |
| | Middle Magdalenian | - | - | 0 | - | | | | | | | | - | 0 | 0 | 0 | 0 | 28 | 7 |
| les | | 0 | - | 0 | 0 | | | | | | | | - | 0 | 0 | 0 | 0 | 40 | |
| Bois du Cantet | boyau 7 | - | - | 0 | - | | | | | | | 0 | - | - | - | 0 | 0 | [41] | 160 |
| Cantet | Magdalenian level | 0 | - | 0 | 0 | | | | | | - | 0 | - | 0 | 0 | 0 | 0 | [41] | • |
| La Vache | "Salle Monique" | 0 | - | 0 | 0 | | | | | | | 0 | - | - | 0 | 0 | 0 | 42 | |
| Conques | C2 | 0 | - | 0 | 0 | | | | | - | 0 | - | - | - | 0 | 0 | 0 | [43] | • |
| Conques | c | 0 | - | 0 | 0 | | | | | - | - | - | - | - | 0 | 0 | 0 | [43] | |
| Abeurador | 5 central area | - | - | 0 | - | | | | | - | - | 0 | - | - | - | 0 | 0 | [31] | 135 |
| Abeurador | 7 central area | - | - | 0 | 0 | | | | | - | - | 0 | - | - | - | 0 | 0 | [31] | 127 |
| Abeurador | 8 central area | - | - | 0 | - | | | | | - | - | 0 | - | - | - | 0 | 0 | [31] | 459 |
| Abeurador | 10 central area | - | - | - | - | | | | | - | - | 0 | - | - | - | 0 | 0 | [31] | 550 |
| Grotte du Salpêtre de Pompignan | 1A | 0 | - | - | - | | | | 0 | - | - | 0 | - | - | - | 0 | 0 | [28] | 193 |
| Abri Fontalès | | 0 | - | - | 0 | | | | - | - | - | 0 | - | 0 | 0 | 0 | 0 | [44] | |
| Peyrugues | 14 | - | - | 0 | 0 | | | | | - | - | - | 0 | - | 0 | 0 | 0 | [45] | |
| Peyrugues | 12 | - | - | 0 | 0 | | | | | 0 | - | - | 0 | - | 0 | 0 | 0 | 45 | • |
| Peyrugues | 16 | 0 | - | 0 | 0 | | | | | - | - | 0 | 0 | 0 | 0 | 0 | 0 | [45] | |
| Peyrugues | 18 | - | - | 0 | 0 | | | | | - | - | 0 | 0 | - | 0 | 0 | 0 | 45 | |
| Peyrugues | 20 | 0 | - | 0 | 0 | | | | | - | - | - | 0 | - | 0 | 0 | 0 | [45] | • |
| Peyrugues | 22 | 0 | - | 0 | 0 | | | | | - | - | 0 | 0 | 0 | 0 | 0 | 0 | [45] | |
| Peyrugues | ю | - | - | 0 | 0 | | | | | - | - | 0 | - | - | 0 | 0 | 0 | [45] | |
| Peyrugues | 5 | - | - | 0 | 0 | | | | | - | - | - | 0 | 0 | 0 | 0 | 0 | [45] | • |
| Peyrugues | 9 | - | - | 0 | 0 | | | | | | - | 0 | 0 | 0 | 0 | 0 | 0 | [45] | |
| Peyrugues | 6 | - | - | 0 | 0 | | | | | | - | - | 0 | - | 0 | 0 | 0 | 45 | |
| | | | | | | | | | | | | | | | | | | | (Continued) |
| | A Present-day Dufaure Dufaure Dufaure Dufaure Dufaure Dufaure Dufaure La grotte Duruthy La grotte Duru | | Stratigraphic un 5 5 5 5 6 6 6 5 5 5 4 4 5 5 5 6 1 1 1 1 1 1 5 5 5 6 1 <l< th=""><th>Stratigraphic uni Microtus occonomi 3 3 3 4 4 4 5 4 5 5 6 5 6 5 7 5 7 5 7 5 8 5 6 5 7 5 7 5 7 5 7 6 7 6 7 7 8 7 14 1 14 1 14 1 15 1 16 1 17 1 18 1 19 1 1 1 1 1 1 1 1 1 1 1 1 1 1 1 1 1 1 1 1 <</th><th>Stratigraphic uni Stratigraphic uni Stratigraphic uni Stratigraphic uni <th>Image: second second</th><th>Image: series of the series of the</th><th>Image: series of the series</th><th>Image: state of the state</th><th>Image: series of the series</th><th>Image: state stat</th><th>And and and and and and and and and and a</th><th>Image: single single</th><th>unaimendenticity</th><th>undergitted </th><th>unablemblebbe v <</th><th>an indergituriz</th><th>an alterplication a. a.</th><th>unoblemptivity</th></th></l<> | Stratigraphic uni Microtus occonomi 3 3 3 4 4 4 5 4 5 5 6 5 6 5 7 5 7 5 7 5 8 5 6 5 7 5 7 5 7 5 7 6 7 6 7 7 8 7 14 1 14 1 14 1 15 1 16 1 17 1 18 1 19 1 1 1 1 1 1 1 1 1 1 1 1 1 1 1 1 1 1 1 1 < | Stratigraphic uni Stratigraphic uni Stratigraphic uni Stratigraphic uni <th>Image: second second</th> <th>Image: series of the series of the</th> <th>Image: series of the series</th> <th>Image: state of the state</th> <th>Image: series of the series</th> <th>Image: state stat</th> <th>And and and and and and and and and and a</th> <th>Image: single single</th> <th>unaimendenticity</th> <th>undergitted </th> <th>unablemblebbe v <</th> <th>an indergituriz</th> <th>an alterplication a. a.</th> <th>unoblemptivity</th> | Image: second | Image: series of the | Image: series of the series | Image: state of the state | Image: series of the series | Image: state stat | And a | Image: single | unaimendenticity | undergitted | unablemblebbe v < | an indergituriz | an alterplication a. a. | unoblemptivity |

| 0 1 0 0 1 0 1 0 | The sector of the secto | Site number of Fig 1 | Site | Stratigraphic units | sumonoseo sutorsiM | sitsənge-silevne sutonoiM | Microtus gregalis | suənsrətdus (.T) sutorsiM | <pre>sufation: (T) duodecimcostatus </pre> | xəlqitlum (.T) zutoroiM Suloərəlg symonointtəlO | .ds sulidomned2 | Dicrostonyx torquatus | silevin symonoidO | suidinqms slooivnA | subiges elociviA | suoitevive sumaboqA | suniərəup symoil 3 | silg silÐ | Cricetus cricetus | eniluted steicic | References | INM |
|---|---|----------------------|--------------------|-----------------------------|--------------------|---------------------------|-------------------|---------------------------|--|--|-----------------|-----------------------|-------------------|--------------------|------------------|---------------------|-------------------------------|-----------|-------------------|------------------|-------------|-----------|
| Prismet C3 1 1 0 1 0 1 0< | Primate C3 0 1 0 0 1 0< | 13 | Pevrazet | C2 | - | - | 0 | | | | 0 | 0 | 0 | - | 0 | - | 0 | 0 | - | 0 | Unpublished | [100–150 |
| Primeter Calement 1 1 0 0 1 1 0 1 1 0 1 1 0 1 1 0 1 1 0 1 | Primetic Cetametic 1 1 0 0 1 0 0 1 0 0 1 0 0 1 0 0 1 0 0 1 0 0 1 0 0 1 0 0 1 0 0 1 0 0 1 0 0 1 0 0 1 0 0 1 0 0 1 0 | 5 | Pevrazet | C3 | 0 | - | 0 | 0 | | - | 0 | 0 | 0 | - | 0 | 0 | - | 0 | 0 | 0 | Unpublished | [100-150 |
| Peynact us7 1 1 0 0 1 0 0 1 0 | Performe ust 1 1 0 0 1 0 0 1 0 | 13 | Peyrazet | C4sommet | - | - | 0 | 0 | | 1 | 0 | 0 | 0 | - | 0 | - | - | 0 | 0 | - | Unpublished | [200-250] |
| PCode Combe C2 1 1 0 0 0 0 0 1 0 </th <th>Proceedome CC I <thi< th=""> I</thi<></th> <th>13</th> <th>Peyrazet</th> <td>ns 7</td> <td>-</td> <td>-</td> <td>0</td> <td>0</td> <td></td> <td>1</td> <td>0</td> <td>0</td> <td>-</td> <td>-</td> <td>0</td> <td>0</td> <td>0</td> <td>0</td> <td>0</td> <td>-</td> <td>Unpublished</td> <td>[200-250]</td> | Proceedome CC I <thi< th=""> I</thi<> | 13 | Peyrazet | ns 7 | - | - | 0 | 0 | | 1 | 0 | 0 | - | - | 0 | 0 | 0 | 0 | 0 | - | Unpublished | [200-250] |
| Proced Combe C5 1 1 1 0 < | Pic de Combe C5 1 < | 14 | Roc de Combe | C2 | 0 | - | - | 0 | 0 | | | 0 | 0 | 0 | 0 | - | 0 | - | 0 | 0 | [29,46] | 7 |
| PSC of Combe C7 1 1 1 0 0 1 1 0 0 1 0 0 1 0 < | PCrode Combe C7 1 < | 4 | Roc de Combe | C5 | - | - | - | 0 | | | | 0 | 0 | - | 0 | 0 | 0 | 0 | 0 | 0 | [29,46] | 54 |
| Rede Control C3 1 1 0 1 1 0 1 1 0 </th <th>Cd Cd 1 1 0 1 1 0 1 1 0 1 1 0 1 0 1 0</th> <th>4</th> <th>Roc de Combe</th> <td>C7</td> <td>-</td> <td>-</td> <td>-</td> <td>0</td> <td>0</td> <td></td> <td></td> <td>0</td> <td>-</td> <td>-</td> <td>0</td> <td>0</td> <td>-</td> <td>0</td> <td>0</td> <td>0</td> <td>29,46</td> <td>294</td> | Cd Cd 1 1 0 1 1 0 1 1 0 1 1 0 1 0 1 0 | 4 | Roc de Combe | C7 | - | - | - | 0 | 0 | | | 0 | - | - | 0 | 0 | - | 0 | 0 | 0 | 29,46 | 294 |
| | Indefinition F 1 <t< th=""><th>4</th><th>Roc de Combe</th><td>C8</td><td>0</td><td>-</td><td>-</td><td>0</td><td></td><td></td><td>-</td><td>0</td><td>-</td><td>-</td><td>0</td><td>-</td><td>-</td><td>0</td><td>0</td><td>0</td><td>[29,46]</td><td>31</td></t<> | 4 | Roc de Combe | C8 | 0 | - | - | 0 | | | - | 0 | - | - | 0 | - | - | 0 | 0 | 0 | [29,46] | 31 |
| Combedenatione (Fig. 1) (1) (2) (2) (2) (2) (2) (2) (2) (2) (2) (2 | Condenciental Color 1 1 1 0 0 1 1 1 1 0 0 1 0 1 1 1 0 0 1 0 1 0 1 1 0 0 1 0 | 15 | Le piage | L | 0 | - | - | 0 | | | | 0 | 0 | - | 0 | 0 | 0 | 0 | 0 | 0 | [47] | ŧ |
| Les Flux. FIC 1 1 0 0 1 1 0 <t< th=""><th>Les Fleux FIC 1 0 0 0 1 0 <th< th=""><th>16</th><th>Combe-Grenal</th><th>C20</th><th>-</th><th>-</th><th>0</th><th>0</th><th></th><th></th><th></th><th>0</th><th>-</th><th>-</th><th>0</th><th>0</th><th>0</th><th>0</th><th>0</th><th>0</th><th>29,46</th><th>20</th></th<></th></t<> | Les Fleux FIC 1 0 0 0 1 0 <th< th=""><th>16</th><th>Combe-Grenal</th><th>C20</th><th>-</th><th>-</th><th>0</th><th>0</th><th></th><th></th><th></th><th>0</th><th>-</th><th>-</th><th>0</th><th>0</th><th>0</th><th>0</th><th>0</th><th>0</th><th>29,46</th><th>20</th></th<> | 16 | Combe-Grenal | C20 | - | - | 0 | 0 | | | | 0 | - | - | 0 | 0 | 0 | 0 | 0 | 0 | 29,46 | 20 |
| Borie el Ry Laborat 1 | Borie al Ry Latorian 1 | 17 | Les Fieux | F1C | - | - | 0 | 0 | | | | - | 0 | - | - | 0 | 0 | 0 | 0 | 0 | Unpublished | |
| | | 8 | Borie del Rey | Laborian | 0 | - | 0 | 0 | | | | 0 | - | - | 0 | 0 | 0 | 0 | 0 | 0 | [48] | |
| | | 19 | Le Flageolet 1 | II-1 | - | - | - | 0 | | | | 0 | 0 | - | 0 | - | 0 | 0 | 0 | 0 | [29,46] | 29 |
| | | 19 | Le Flageolet 1 | 2 | - | - | - | 0 | | | | 0 | 0 | - | 0 | - | 0 | 0 | 0 | 0 | [29,46] | 22 |
| | | 19 | Le Flageolet 1 | > | 0 | - | - | 0 | | | | 0 | 0 | - | 0 | 0 | 0 | 0 | 0 | 0 | [29,46] | 13 |
| | | 6 | Le Flageolet 1 | NI | 0 | - | - | 0 | | | | - | 0 | - | 0 | 0 | 0 | 0 | 0 | 0 | [29,46] | 9 |
| | | 19 | Le Flageolet 1 | XI-III/ | - | - | - | 0 | | | - | 0 | - | - | 0 | - | - | 0 | 0 | 0 | [29,46] | 290 |
| | | 19 | Le Flageolet 1 | × | - | - | - | 0 | | | - | 0 | - | - | 0 | 0 | - | 0 | 0 | 0 | [29,46] | 30 |
| Le Flageolet 2 K 1 <th1< th=""> 1 1</th1<> | Le Flageolet 2 K 1 | 19 | Le Flageolet 2 | = | 0 | - | 0 | 0 | | | | 0 | 0 | - | 0 | - | 0 | 0 | 0 | 0 | [29,46] | 5 |
| Moulin du Roc "Couche Bigarrée" 1 1 0 0 1 0 1 0 1 0 1 0 1 0 1 0 1 0 1 0 1 1 0 1 1 0 1 <th< th=""><th>Moulin du Roc "Couche Bigarrie" 1 1 0 0 0 1 0 1 0 1 0 1 0 1 0 0 1 0 1 0 0 1 0 0 1 0 0 1 0 <th< th=""><th>6</th><th>Le Flageolet 2</th><th>×</th><th>-</th><th>-</th><th>-</th><th>-</th><th></th><th></th><th></th><th>0</th><th>-</th><th>-</th><th>0</th><th>0</th><th>-</th><th>-</th><th>0</th><th>0</th><th>[29,46]</th><th>27</th></th<></th></th<> | Moulin du Roc "Couche Bigarrie" 1 1 0 0 0 1 0 1 0 1 0 1 0 1 0 0 1 0 1 0 0 1 0 0 1 0 0 1 0 <th< th=""><th>6</th><th>Le Flageolet 2</th><th>×</th><th>-</th><th>-</th><th>-</th><th>-</th><th></th><th></th><th></th><th>0</th><th>-</th><th>-</th><th>0</th><th>0</th><th>-</th><th>-</th><th>0</th><th>0</th><th>[29,46]</th><th>27</th></th<> | 6 | Le Flageolet 2 | × | - | - | - | - | | | | 0 | - | - | 0 | 0 | - | - | 0 | 0 | [29,46] | 27 |
| Moulin du Roc "Couche Brune S.I." 1 < | Moulin du Roc "Couche Brune S.I." 1 < | 20 | Moulin du Roc | "Couche Bigarrée" | - | - | 0 | 0 | | | | 0 | 0 | - | 0 | - | 0 | - | 0 | 0 | [49] | 64 |
| Moulin du Roc "Couche Jaune" I< | Moulin du Roc "Couche Jaune" I< | 20 | Moulin du Roc | "Couche Brune S.I." | - | - | - | - | | | | 0 | 0 | - | - | - | - | - | 0 | 0 | [49] | 119 |
| La Ferraseie D 1 1 1 1 1 1 1 1 1 1 0 Abri du Factur Aurignacian I/V 0 1 1 0 | Ia Ferrasse D 1 </th <th>20</th> <th>Moulin du Roc</th> <th>"Couche Jaune"</th> <th>-</th> <th>-</th> <th>-</th> <th>0</th> <th></th> <th></th> <th></th> <th>0</th> <th>0</th> <th>-</th> <th>0</th> <th>0</th> <th>0</th> <th>0</th> <th>0</th> <th>0</th> <th>[49]</th> <th>42</th> | 20 | Moulin du Roc | "Couche Jaune" | - | - | - | 0 | | | | 0 | 0 | - | 0 | 0 | 0 | 0 | 0 | 0 | [49] | 42 |
| Abri Pataud $3 (perigordian V)$ 0 1 0 | Abri Pataud $3 (\text{periodian V})$ $3 (periodian V$ | 5 | La Ferrassie | ۵ | - | - | - | 0 | | | | 0 | - | - | 0 | 0 | 0 | 0 | 0 | 0 | [29,46] | 8 |
| Abri Pataud 5 (perigorcian (V) 0 1 0 | Abri Pataud 5 (perigordian (V) 0 1 0 | 23 | Abri Pataud | 3 (perigordian VI) | 0 | - | 0 | 0 | | | | 0 | 0 | - | 0 | 0 | - | 0 | 0 | 0 | [50] | |
| Abri Pataud $7/8$ 0 1 1 0 0 1 1 0 | Abri Pataud $7/8$ 0 1 1 0 0 1 1 0 0 1 1 0 0 1 1 0 0 1 1 0 0 0 0 1 1 0 0 1 1 0 0 1 1 0 0 0 0 1 1 0 0 1 1 0 1 | ដ | Abri Pataud | 5 (perigordian IV) | 0 | - | 0 | 0 | | | | 0 | 0 | - | 0 | 0 | 0 | 0 | 0 | 0 | [50] | |
| Grotte de Comarque . 1 1 0 0 0 1 0 0 1 0 0 1 0 | Grotte de Comarque . 1 1 0 0 0 1 0 0 1 0 | 23 | Abri Pataud | 7/8 | 0 | - | - | - | | | | 0 | - | - | 0 | - | - | 0 | 0 | 0 | [20] | |
| Abridu Facteur Aurignacian 0 1 0 0 1 0 0 1 0 0 0 1 0 <th>Abridu Facteur Aurignacian 0 1 0 0 1 0<th>33</th><th>Grotte de Comarque</th><th>ı</th><th>-</th><th>-</th><th>0</th><th>0</th><th></th><th></th><th></th><th>-</th><th>0</th><th>-</th><th>0</th><th>0</th><th>-</th><th>0</th><th>0</th><th>0</th><th>51</th><th>•</th></th> | Abridu Facteur Aurignacian 0 1 0 0 1 0 <th>33</th> <th>Grotte de Comarque</th> <th>ı</th> <th>-</th> <th>-</th> <th>0</th> <th>0</th> <th></th> <th></th> <th></th> <th>-</th> <th>0</th> <th>-</th> <th>0</th> <th>0</th> <th>-</th> <th>0</th> <th>0</th> <th>0</th> <th>51</th> <th>•</th> | 33 | Grotte de Comarque | ı | - | - | 0 | 0 | | | | - | 0 | - | 0 | 0 | - | 0 | 0 | 0 | 51 | • |
| Abridu Facteur Perigordian V 0 1 0 1 1 0 0 1 0 0 1 0< | Abridu Facteur Perigordian V 0 1 0 1 0 0 1 0< | 24 | Abri du Facteur | Aurignacian | 0 | - | 0 | 0 | | | | 0 | - | - | 0 | 0 | - | 0 | 0 | 0 | 52 | • |
| Castanet Aurignacian A/Aurignacian 1 0 1 0 0 1 0 0 26 0 26 26 26 26 26 26 26 26 26 26 26 26 26 26 27.6 26 <t< th=""><th>Castanet Aurignacian A/Aurignacian 1 0 1 0 0 1 0 0 1 0 0 1 0 0 1 0 0 1 0</th><th>24</th><th>Abri du Facteur</th><th>Perigordian V</th><th>0</th><th>-</th><th>0</th><th>0</th><th></th><th>1</th><th>0</th><th>0</th><th>-</th><th>-</th><th>0</th><th>0</th><th>0</th><th>0</th><th>0</th><th>0</th><th>[52]</th><th></th></t<> | Castanet Aurignacian A/Aurignacian 1 0 1 0 0 1 0 0 1 0 0 1 0 0 1 0 0 1 0 | 24 | Abri du Facteur | Perigordian V | 0 | - | 0 | 0 | | 1 | 0 | 0 | - | - | 0 | 0 | 0 | 0 | 0 | 0 | [52] | |
| Combe-Saurière1 III 1 1 1 1 0 0 1 1 0 0 1 1 0 0 1 1 0 0 0 1 1 0 0 0 0 29.46 Combe-Saurière1 IV 1 1 1 1 1 1 0 0 29.46 Combe-Saurière1 VA 0 1 1 1 1 0 0 29.46 Pont d'Ambon 2-3A 1 1 0 0 1 0 0 0 29.46 Pont d'Ambon 2-3A 1 1 1 0 0 1 1 0 0 0 29.46 Pont d'Ambon 3BC 1 1 1 0 0 1 1 0 0 0 0 29.46 | Combe-Saunière1 II 1 1 1 1 0 1 1 0 0 1 1 0 0 1 1 0 0 1 1 0 | 25 | Castanet | Aurignacian A/Aurignacian 1 | 0 | - | 0 | 0 | 0 | | - | 0 | 0 | - | 0 | 0 | 0 | 0 | 0 | 0 | [26] | |
| Combe-Saurière1 IV 1 1 1 1 1 1 1 0 0 1 0 0 29.46 0 29.46 0 1 1 1 1 0 0 1 0 0 0 0 29.46 0 0 1 1 0 0 0 0 29.46 0 20.46 0 0 0 0 0 0 0 0 29.46 0 20.46 0 0 0 0 0 0 0 0 0 0 0 0 0 0 29.46 0 | Combe-Saunière1 IV 1 1 1 1 1 1 1 1 0 0 1 0 0 0 0 29.46 Combe-Saunière1 VA 0 1 1 0 0 1 0 0 0 0 0 29.46 Pontd'Ambon 2-3A 1 1 1 0 1 0 0 0 0 0 29.46 Pontd'Ambon 2-3A 1 1 1 0 1 1 0 1 1 0 0 0 0 29.46 Pontd'Ambon 3BC 1 1 1 0 1 1 0 0 1 1 0 1 1 1 0 0 0 0 0 29.46 Pontd'Ambon 3BC 1 1 1 0 1 1 0 1 1 0 0 0 <th>26</th> <th>Combe-Saunière I</th> <th>Ξ</th> <th>-</th> <th>-</th> <th>-</th> <th>0</th> <th>0</th> <th></th> <th>-</th> <th>0</th> <th>-</th> <th>-</th> <th>0</th> <th>-</th> <th>-</th> <th>0</th> <th>0</th> <th>0</th> <th>[29,46]</th> <th>54</th> | 26 | Combe-Saunière I | Ξ | - | - | - | 0 | 0 | | - | 0 | - | - | 0 | - | - | 0 | 0 | 0 | [29,46] | 54 |
| Combe-Saunière1 VA 0 1 1 0 0 1 0 1 0 0 0 0 0 29.46 0 | Combe-Saunière1 VA 0 1 1 0 0 1 0 1 0 0 0 0 1 29.46 29.46 29.46 29.46 29.46 20.4 20 | 26 | Combe-Saunière I | ≥ | - | - | - | 0 | 0 | | - | - | - | - | 0 | 0 | - | 0 | 0 | 0 | [29,46] | 291 |
| Pont d'Ambon 2-3A 1 1 1 0 0 1 1 0 0 1 1 0 0 1 1 0 0 1 1 0 0 1 1 0 0 0 0 0 0 29.46 29.46 29.46 20.46 | Pont d'Ambon 2-3A 1 1 1 0 0 1 0 0 1 1 0 0 1 1 0 0 1 1 0 0 1 1 0 0 1 1 0 0 1 1 0 0 1 1 0 0 1 1 0 0 1 1 0 0 1 1 0 0 1 1 0 0 1 1 0 0 1 1 0 0 1 1 0 0 1 1 0 0 1 1 0 0 1 1 0 0 1 1 0 0 1 <th1< th=""> 1 <th1< th=""> <</th1<></th1<> | 26 | Combe-Saunière I | VA | 0 | - | - | 0 | | | | - | 0 | - | 0 | 0 | 0 | 0 | 0 | 0 | [29,46] | 13 |
| Pont d'Ambon 3BC 1 1 1 0 0 1 0 0 1 1 0 0 1 1 0 0 1 1 0 0 1 1 0 0 1 1 0 0 1 1 0 0 0 1 1 0 0 0 1 1 0 0 0 1 1 0 0 0 1 1 0 0 0 1 1 0 0 0 1 1 0 0 0 1 1 0 0 0 1 1 0 0 0 1 1 0 0 0 1 1 1 0 0 0 1 1 1 1 1 1 1 1 1 1 1 1 1 1 1 1 1 <th1< th=""> 1 1 <</th1<> | Pont d'Ambon 3BC 1 1 0 0 1 0 0 1 1 0 0 1 1 0 0 1 1 0 0 1 1 0 0 1 1 0 0 1 1 0 0 0 1 1 0 0 0 1 1 0 0 0 1 1 0 0 0 1 1 0 0 0 1 1 0 0 0 1 1 0 0 0 1 1 0 0 0 1 1 0 0 0 1 1 0 0 0 1 1 0 0 0 1 1 0 0 0 1 1 0 0 0 1 1 0 0 0 1 1 0 0 0 1 1 | 27 | Pont d'Ambon | 2-3A | - | - | - | 0 | | 1 | - | 0 | 0 | - | 0 | - | - | 0 | 0 | 0 | [29,46] | 595 |
| | Continue | 27 | Pont d'Ambon | 3BC | - | - | - | 0 | | - | 0 | 0 | 0 | - | 0 | - | - | 0 | 0 | 0 | [29,46] | 79 |

| Site number of Fig 1 | Site | stinu ວirlqsາຢູ່ໃກສາໃ | sumonoseo sutorsiM | sitseype-silevie arvalis-agrestis | Microtus gregalis | Microtus (.T, subterraneus Microtus (.T, duodecimcostatus | x9lqiflum (.T) suforvita | Clethrionomys glareolus | .qs sulinqomnəq2 | Dicrostonyx torquatus | silevin symonoidD | suidinqms slooivnA | subiqes elocivnA | suoibsvlγs sumeboqA suniờneup sγmoil∃ | sile sile | sup subscription of the su | Sicista betulina | References | Z |
|----------------------|---------------------------|-----------------------|--------------------|-----------------------------------|-------------------|--|--------------------------|-------------------------|------------------|-----------------------|-------------------|--------------------|------------------|--|-----------|--|------------------|-------------|------|
| 27 | Pont d'Ambon | 4 | - | - | - | 0 | | 0 | - | 0 | 0 | - | 0 | - | 0 | 0 | | [29,46] | 45 |
| 28 | Roc de Marcamps | 2 | - | - | - | 0 | | 0 | - | 0 | 0 | - | 0 | 1 | 0 | 0 | 0 | 29,46 | 206 |
| 28 | Roc de Marcamps | С | - | - | - | 0 | | 0 | - | 0 | 0 | - | 0 | 0 0 | | 0 | | 29,46 | 498 |
| 28 | Roc de Marcamps | 4 | - | - | - | 0 0 | 0 | 0 | - | 0 | 0 | - | 0 | + | 0 | 0 | 0 | [29,46] | 358 |
| 28 | Roc de Marcamps | 5 | - | - | - | 0 0 | | 0 | - | 0 | 0 | - | 0 | 0 0 | | 0 | | [29,46] | 114 |
| 28 | Roc de Marcamps | 7–8 | 0 | - | - | 0 | | 0 | 0 | - | 0 | - | 0 | 000 | | | | [29,46] | 44 |
| 29 | La Roche à Pierrot | EJJ | 0 | - | - | 0 0 | | 0 | 0 | 0 | 0 | - | 0 | 0 0 | | | | [29,46] | 109 |
| 29 | La Roche à Pierrot | EJOP | 0 | - | - | 0 0 | | 0 | 0 | 0 | 0 | - | 0 | 0 0 | | | | [29,46] | 68 |
| 30 | Abri Pintaud-Gaudry | 2 | - | - | - | 1 0 | | - | - | - | 0 | - | 0 | 1 | | 0 | | [29,46] | 281 |
| 31 | Abri Ragout | В | - | - | ÷ | | | 0 | - | 0 | 0 | - | | 0 0 | | | | [53] | 23 |
| 32 | Bois Ragot | 5 | - | - | - | | | - | - | - | 0 | - | 0 | 1 | | | | [54] | 119 |
| 33 | Taillis des Coteaux | BII | - | - | - | 000 | | - | - | - | - | - | 0 | 0 | | - | | [55,56] | 823 |
| 33 | Taillis des Coteaux | IIIA | - | - | - | | | - | - | - | - | - | - | - | | | | [55,56] | 2170 |
| 33 | Taillis des Coteaux | IIIB | - | - | - | 0 0 | | 0 | - | - | 0 | - | - | | | | | [22,56] | 679 |
| 33 | Taillis des Coteaux | ργ | - | - | - | | | 0 | - | - | 0 | - | | 0 | | | | [55,56] | 31 |
| ŝ | Taillis des Coteaux | VIA | - | - | - | 0 0 | | 0 | - | - | 0 | - | 0 | 0 | 0 | 0 | 0 | ([55,56] | 34 |
| 33 | Taillis des Coteaux | VIG | - | - | - | | | 0 | - | - | - | - | | 0 | | | | [55,56] | 188 |
| 33 | Taillis des Coteaux | VIIA | - | - | - | | | 0 | - | - | 0 | - | 0 | + | | | | [55,56] | 138 |
| 34 | Abri Garenne (Grand Abri) | B1/B2 | - | - | - | 0 0 | | 0 | - | - | - | - | | 0 | | 0 | | [57] | |
| 35 | Les Cottés | US 2 | 0 | - | - | 000 | | 0 | 0 | - | 0 | 0 | | 0 | | | | Unpublished | 10 |
| 35 | Les Cottés | US 4 upper phase | 0 | - | - | 0 0 | | 0 | - | 0 | 0 | - | 0 | 1 0 | | 0 | | Unpublished | 28 |
| 35 | Les Cottés | US 4 lower phase | 0 | - | ÷ | 0 0 | | 0 | - | 0 | 0 | - | 0 | 1 | | | | Unpublished | 10 |
| 35 | Les Cottés | 0S 6 | 0 | - | - | 0 | 0 | 0 | - | 0 | 0 | - | | 0 0 | 0 | 0 | 0 | Unpublished | 14 |
| 36 | Abri Fritsch | | - | - | - | | | 0 | 0 | - | 0 | 0 | | 0 | | | | 28 | • |
| | | | | | | | | | | | | | | | | | | | |

doi:10.1371/journal.pone.0145600.t001

Table 1. (Continued)

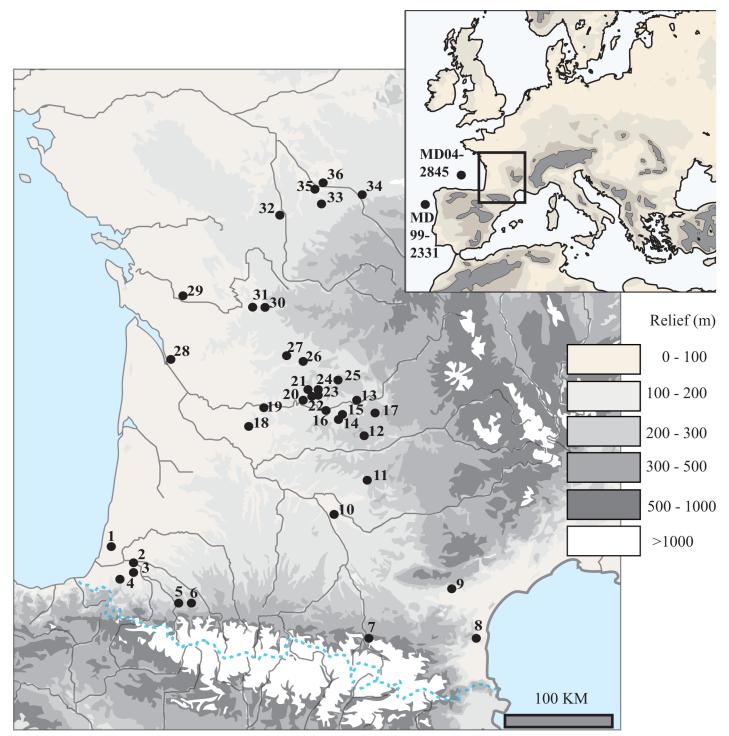


Fig 1. Geographic map with the location of the archeological sites used in this study along with the location of the deep-sea cores whose sedimentary record helped to establish the paleoclimatic correlations (MD04-2845 and MD99-2331). Numbers identify the archeological sites as follows: 1-Dufaure. 2-Grotte Duruthy. 3-Bourrouilla. 4- Isturitz. 5-Espélugues. 6-Bois du Cantet. 7-La Vache. 8-Conques. 9-Abeurador. 10-Grotte du Salpêtre de Pompignan. 11-Abri Fontalès. 12-Peyrugues. 13-Peyrazet. 14-Roc de Combe. 15-Le Piage. 16-Combe Grenal. 17-Les Fieux. 18-Borie del Rey. 19-Le Flageolet 1 and 2. 20-Moulin du Roc. 21-La Ferrassie. 22-Abri Pataud. 23-Grotte Comarque. 24-Abri du Facteur. 25-Castanet. 26-Combe Saunière. 27-Pont d'Ambon. 28-Roc de Marcamps. 29-La Roche à Pierrot. 30-Montgaudier (Abri Pintaud-Gaudry). 31-Abri Ragout. 32-Bois Ragot. 33-Taillis-des-Coteaux. 34-Abri Garenne. 35-Les Cottés. 36-Abri Fritsch.

doi:10.1371/journal.pone.0145600.g001

limited presence of the pine vole (*Microtus (Terricola) subterraneus*) in the northern part of the region, whereas the Mediterranean pine vole (*Microtus (Terricola) duodecimcostatus*) is restricted to the southeastern part as is the snow vole (*Chionomys nivalis*), a rupicolous species which inhabits middle and high latitudes of the Pyrenees Mountains [<u>37</u>].

For the present study, a database of 94 stratigraphic units was compiled from 37 archaeological and paleontological sites (Table 1) located in southwestern France (Fig 1). All the sites are located at altitudes lower than 250 meters, except for four sites (La Vache, altitude = 580 m; Espélugues, altitude = 430 m; Bois du Cantet, altitude = 380 m; Salpêtre de Pompignan, altitude = 380 m). Only assemblages with at least one radiocarbon date have been considered. At least twenty different rodent species belonging to five families inhabited southwestern France during the Late Pleistocene. Today, seven of them do not inhabit southwestern France: the northern birch mouse (Sicista betulina), the common hamster (Cricetus cricetus), the striped field mouse (Apodemus agrarius), the ground squirrel (Spermophilus sp.), the root vole (Microtus oeconomus), the narrow-headed vole (Microtus gregalis) and the collared lemming (Dicrostonyx torquatus). The last four species, which today inhabit significantly higher latitudes than southwestern France, are considered in this paper to be cold-climate rodents. On the contrary rodents still living in southwestern France, with a distribution extending up to 60°N of latitude, including the fat dormouse (Glis glis), the garden dormouse (Eliomys quercinus), the Mediterranean pine vole (M. (T.) duodecimcostatus), the pine vole (M. (T.) subterraneus), the water vole (Arvicola amphibius), the southern water vole (Arvicola sapidus), the bank vole (Clethrionomys glareolus) and the wood mouse (Apodemus sylvaticus) are considered as species of temperate climate.

Presence vs. absence data were preferred (<u>Table 1</u>), as in many studies there is no mention of the minimum number of individuals and how it could result from ecological and taphonomic processes such as predator action, seasonality, or mode of burial [<u>37,58,59</u>]. Binary codes 0 and 1 were consequently assigned respectively to the absence and presence of a given rodent species within a stratigraphic unit. Following the principle of "total evidence", all species were included in the database for the multivariate analyses, except *Apodemus agrarius*, which was only identified at Bouziès-Q in the Quercy region without full detail on the associated small mammals [<u>60</u>]. *Microtus agrestis* and *M. arvalis* occurrences were computed as *M. arvalis/agrestis* due to the lack of differentiation between these taxa in many studies.

The database used was built using the maximum number of archaeological stratigraphic assemblages that are dated by radiocarbon methods, and thus includes archaeological sites where taphonomic information is lacking. Even if different reasons might explain the absence of a rodent species in a faunal list (other than its total absence), such as sampling biases or preferential hunting strategies of their predators (e.g. weasel), we argue that the statistical analysis of such a large dataset should reduce the potential interpretive biases regarding observed changes in the community structures of rodents.

Building a time scale with increasing time-intervals

In the present study, changes in faunal communities are investigated on a regional scale by combining the datasets from several archaeological and palaeontological sites into time periods, in order to obtain a representative faunal spectrum of a region for a specific period [61].

In most palaeoecological works, stratigraphic units are either grouped by predetermined periods (such as the Last Glacial Maximum or the Bølling), by using limits defined by other climatic proxies (such as oxygen isotope compositions of ice cores; i.e. [62]) or with user-chosen specific time-intervals (e.g., time intervals of 500, 1000, or 5000 years). Nevertheless, these two methods have several disadvantages. The predetermined periods are often defined by proxies

of global changes that are not necessarily relevant to regional-scale studies where environments are influenced by a combination of climatic, geographic, topographic, and geologic factors. On the other hand, the use of preset time-intervals is complicated by the varying resolution of radiocarbon dates through time (e.g. radiocarbon dates for older periods are characterized by larger standard errors). Consequently, the size of the intervals is often too wide for younger periods, so that some important information might be lost and subtle changes unseen, while on the contrary, datasets for older periods can be over-interpreted as the temporal resolution is too wide relative to the resolution of the raw data.

To overcome these issues, this study relies on a time-scale that is based on time-intervals that are independent of predetermined periods. These time-intervals have varying bin sizes according to time to adapt to the differential chronological resolution of the dataset. The temporal resolution (e.g. the bin width) was set per time period according to the resolution of the radiocarbon dates. A relationship exists between the age of a radiocarbon date and the standard error of this date, as older radiocarbon dates tend to be associated with larger standard errors. Here, we exploit this relationship to propose a time-scale divided into a succession of bins (called here time-intervals) of decreasing width progressively through time from 50 to 10 ky cal. BP.

To calculate these time-intervals, three successive steps were taken:

1. A linear regression (reduced major axis) was calculated between the available radiocarbon dates determined from the studied stratigraphic units (<u>S1 Table</u>) and the square root of the standard error of these dates (<u>S1 Fig</u>):

$$y = 0.00129x - 6.28240; R^2 = 0.624; n = 145; p = 3.5 \times 10^{-32}$$

Here y is the square root of the standard error of date and x is the radiocarbon date. Radiocarbon dates from Les Cottés (Vienne) have recently been obtained [63], and their standard errors are significantly smaller compared to others compiled in the database. They have therefore been excluded from the database when calculating the regression equation (Eq 1).

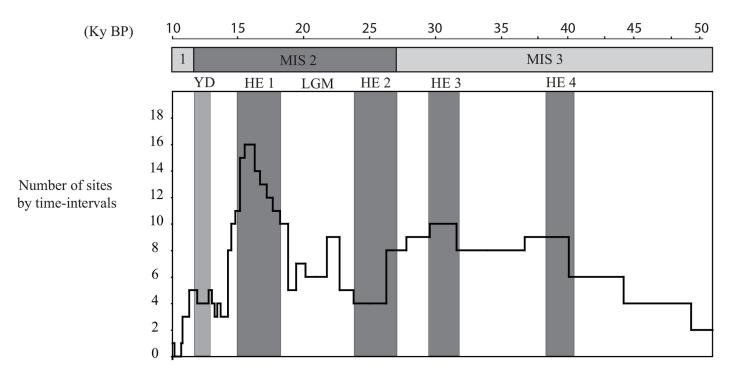
- 2. The starting point was set at $10,000 \pm 40$ yr BP.
- 3. The limits of the time-intervals were computed using Eq 1 and the starting point. Each time-interval is defined by a starting point (e.g. 10,000) and an end point that is equal to the sum of the starting point itself and two times the typical standard error for radiocarbon dates at this starting point, as given by the regression formula (e.g. the standard error for 10,000 is 40, hence the end point is 10,000 + 40 x 2, so that the first interval is 10,000–10,080).


Between 50 and 10 kyr, a total of 56 time-intervals has been calculated, with bin width decreasing progressively from 6582 to 80 years (S2 Table). A stratigraphic unit crosses over one or several time-intervals according to its duration, which is defined by the minimal and maximal radiocarbon ages obtained in each assemblage (S1 Table). All time-intervals are reported along with the total number of stratigraphic units that cross over each of them in S2 Table. For each stratigraphic unit, all chronological information was taken in consideration (radiocarbon dates, cultural attributions) in order to select minimum and maximum radiocarbon dates representative of the occupation. Radiocarbon dates identified as outliers were excluded during this process (S1 Fig). In order to be conservative, these minimal and maximal values correspond respectively to the 2.5% and 97.5% boundaries of the minimal and maximal calibrated age distributions (S1 Table). Dates have been calibrated at 2σ (95.4%) using OxCal 4.2 and IntCal13 calibration curve [64].

Estimating the relative frequency of taxa and multivariate analyses

One might assume that the more abundant a given rodent species is in a region, the higher its probability of capture by predators in several of the region's sites. Consequently, the proportion of sites in which a given rodent is found could be interpreted as signal strength for that species, assuming that sites are equivalent. For a given rodent species, its low frequency in the region indicates a limited distribution either in few locations or in small populations, whereas on the contrary, a high frequency indicates a large distribution and favorable environmental conditions for this species. We thus use the relative frequency of taxa, calculated for each time-interval and each species as follows: the number of stratigraphic units assigned to the time-interval considered in which the species is present divided by the total number of stratigraphic units for the time-interval considered (Fig 2). Consequently, the presence of a species is reduced to the interval [0; 1], corresponding respectively to its absence or presence in all the studied stratigraphic units from one time-interval, with a gradient of abundance between the two extreme values 0 and 1 (Fig 3). In order to be accurate, we calculated 95% confidence intervals for the proportion of each species from each time-interval (S2 Fig), as a function of sample size (here, the number of stratigraphic units) and the number of items in the sample, using the statistical table published in Sokal and Rohlf [65]. For comparison with the temporal variation of relative frequency of taxa presented in Fig.3, we also reported the oxygen isotope compositions of the Greenland ice cores (NGRIP) and the reconstructed Atlantic forest cover based on pollen assemblages from deep-sea cores MD04-2845 and MD99-2331 [6].

The variation in small mammal communities has been investigated by combining two multivariate approaches, both of which are based on the number of stratigraphic units in which each species is present for each time-interval (<u>S3 Table</u>). The first one is a factor analysis exploring the faunal changes that influence communities without any temporal constraint,





doi:10.1371/journal.pone.0145600.g002

PLOS ONE

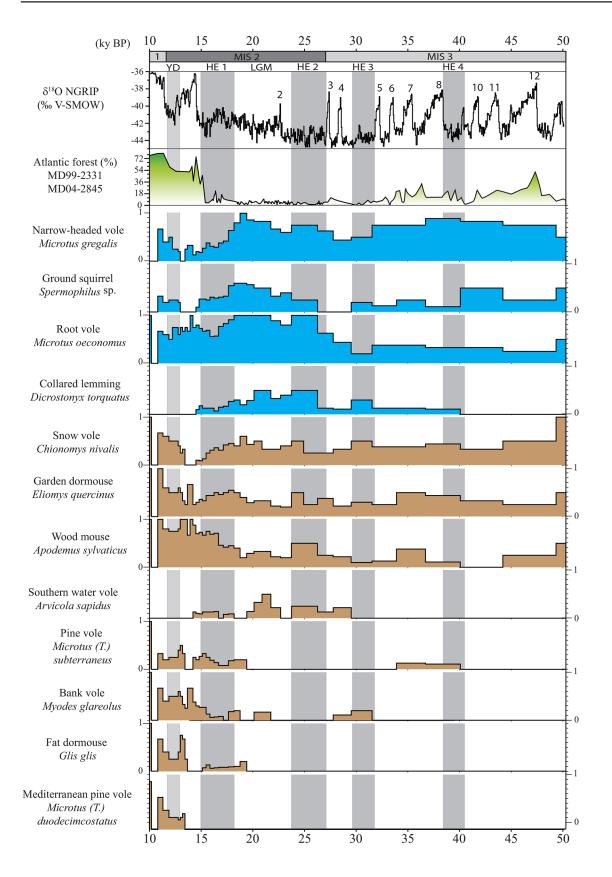


Fig 3. Temporal variations of the occurrences of rodent species in southwestern France during the Late Pleistocene, illustrated by the computed relative frequency of taxa (scale 0–1, cf. text for details). For comparison and discussion are also reported the oxygen isotope compositions of the Greenland ice cores (NGRIP) and the reconstructed Atlantic forest cover based on pollen assemblages from deep-sea cores MD04-2845 and MD99-2331 [6]. Numbers 2–12 refer to the Dansgaard-Oeschger interstadials. Rodent species still present nowadays in the study region are represented in brown, whereas the rodent species that became extinct are represented in blue. Grey intervals indicate the four Heinrich events and the Younger Dryas event. The hatched area indicates time-intervals with no data. The dashed black line represents the separation between Bølling and Allerød periods. See Fig 2 for abbreviations.

doi:10.1371/journal.pone.0145600.g003

PLOS ONE

whereas the second approach is a temporally constrained cluster analysis computed using the Bray-Curtis dissimilarity index in order to hierarchically cluster the time-intervals. These statistics were computed using Past software (Past v.3.05, [66]).

It is worth noting that the estimation of the frequencies of a given taxa can be influenced by the number of stratigraphic units used in the calculation. Thus, for both multivariate analyses, time-intervals constituted by fewer than three stratigraphic units have been excluded. As noted, an individual stratigraphic unit may be included in several time-intervals, but we do not consider the statistical independence of data as a major issue, as we used AFC and cluster analyses solely as methods for exploring our dataset. Besides, the purpose here is not to estimate precisely the presence proportion of particular rodent species, but to reconstruct the main changes in their proportions through time. As a consequence, only the high magnitude changes have been considered in this study.

Results

Evolutionary patterns in the abundance of rodent species

Twelve rodent species, exhibiting noticeable past relative frequency variations, were analyzed for temporal variation of their occurrence in southwestern France (Fig 3). In detail, it is observed that each species, whether still extant or extinct (S2 Fig), is characterized by a distinct temporal pattern of distribution that can be categorized in three main groups.

The first group includes *Glis glis*, *Clethrionomys glareolus*, *Microtus (Terricola) subterraneus*, and *Microtus (Terricola) duodecimcostatus* that were absent during a large part of the Late Pleistocene. These four species appeared progressively after the Last Glacial Maximum (LGM). For example, *C. glareolus* extended its distribution at the end of the Heinrich event 1 and throughout the Bølling-Allerød interval, while *M. (T.) duodecimcostatus* became apparently more widespread from the beginning of the Holocene. Few occurrences of *C. glareolus* and *M. (T.) subterraneus* are observed during MIS 3, probably related to milder periods or events. The pattern presented by *Arvicola sapidus* is difficult to explain so far, with its unexpected increase in abundance during the LGM, while today this rodent only occurs in the freshwater habitats of Portugal, Spain and France.

By contrast, the second group is notably constituted by *Eliomys quercinus* and *Apodemus sylvaticus* that were widespread during the Late Pleistocene, but most often occurred in low abundances, even though three peaks of increasing abundance were recorded at 50 ky BP, 34 ky BP and around 25 ky BP (Fig.3). These two rodent species became abundant at the end of the LGM. *Chionomys nivalis* is characterized by a different pattern of distribution, close to other species that disappeared during the Holocene. This rodent is indeed still present in southwestern France; however it is mainly geographically restricted to locations with large seasonal amplitudes of temperature and important exposures to sunlight, such as the elevated areas of the Pyrenean Mountains.

The last group is composed by rodent species, which were all abundant during the LGM, and recently disappeared from southwestern France (Fig 3). The occurrence of *Microtus oeconomus* can be divided into three distinct phases with: first, a scarce presence until the Heinrich

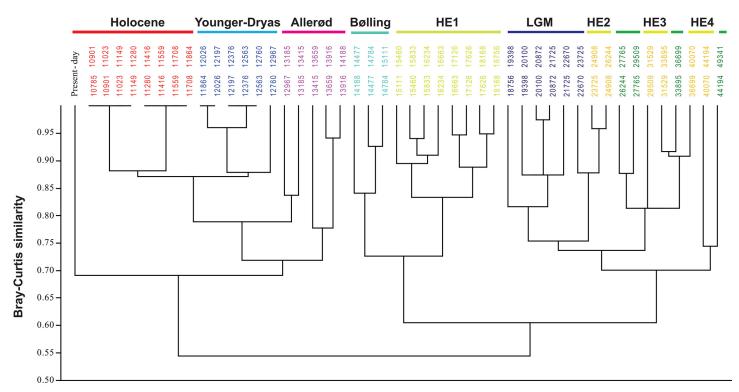


Fig 4. Cluster analysis based on Bray–Curtis dissimilarity and constrained by the succession of time-intervals. Numbers correspond to the time-intervals. The different periods are distinguished by the colors used in $\frac{Fig 5}{5}$. The three green periods that are not named in the figure correspond to periods between Heinrich events 5 and 4, between Heinrich events 4 and 3, Heinrich events 3 and 2. See $\frac{Fig 2}{5}$ for abbreviations.

doi:10.1371/journal.pone.0145600.g004

event 2; second, a common occurrence until the beginning of the Holocene when it disappeared. *Spermophilus* sp. was always present during the Pleistocene, during the Marine Isotope Stage 3 (MIS 3) and the LGM. The presence of *Microtus gregalis* is prominent until the Heinrich event 1 during which its abundance began to decrease until the Younger-Dryas event, which was marked by a sharp peak in its abundance, then followed by a rapid decline and its disappearance during the Holocene. *Dicrostonyx torquatus* presents a unique pattern of distribution with a quasi absence in the sedimentary record older than 35 ky BP. Even if remains from this species were retrieved from archaeological sites dated to the beginning of MIS 3 [35] and MIS 4 [34], its presence was not documented between 50 and 38 ky BP. Populations belonging to this northern holarctic rodent species have been most likely strongly affected by warm climate peaks related to the Dansgaard-Oeschger events of MIS 3 [67], which apparently contributed to their extinction in southwestern France. The abundance of *D. torquatus* increased during Heinrich events 3 and 2, then decreased at the end of the LGM. This rodent finally disappeared during the Bølling event (Fig 3).

Structural changes of rodent communities

By using cluster analysis, two important changes of communities (Fig 4) have been recognized at about 18–19 ky BP and 14.1 ky BP. They correspond to known periods of climatic changes in the northern hemisphere. Three communities have been identified. The first community occurred in a time span between 50 and 19 ky BP, and is characterized by high proportions of rodent species from cold climates (*D. torquatus, M. gregalis, M. oeconomus* and *Spermophilus* sp.). Results from cluster analysis show no important statistical difference between the LGM

and the period between 50 and 18 ky BP. The first shift corresponds to the establishment of a second community defined by a recurrent presence of temperate climate species (*C. glareolus*, *M.* (*T.*) *subterraneus*, *A. sylvaticus* and *E. quercinus*) during both the Heinrich event 1 and Bølling events. Finally, after the second shift at 14.1 ky BP, the Allerød and the Holocene are primarily marked by the presence of temperate species such as *G. glis*, and *M.* (*T.*) *duodecimcostatus*.

The variation in small mammal communities has been investigated, as a second step, by using a factor analysis based on communities from each time-interval (Fig 5). The first and second axes explain more than 70% of the variance. The first axis is based on the opposition between M. (T.) multiplex, C. cricetus and some cold-adapted species (such as M. gregalis and D. torquatus) on one hande and those of temperate climatic conditions (such as G. glis and M. (T.) duodecimcostatus) on the other hand. This first axis separates a group composed of the Holocene, Younger-Dryas and Allerød rodent assemblages from a second one composed of the periods dated between 50 ky BP and the Bølling. This axis shows equally that the intermediate group identified in cluster analysis, which extends from 18 to 14.1 ky BP, is located at the center of the factor analysis, which is characterized by the association of both cold-climate species (such as *M. oeconomus*) and temperate-climate species (*M. arvalis/agrestis* or *E. quercinus*). The second axis opposes C. nivalis, G. glis and M. (T.) duodecimcostatus from A. sapidus, and leads to a distinction of the Heinrich event 4 and Holocene from the Bølling and Allerød periods. Pleistocene events are relatively well separated even though some events show a large variance such as the LGM, even if no statistical differentiation has been observed with clustering analysis.

When patterns identified in the presence proportions of rodent species and the rodent community structure are summed up, three periods can be distinguished: a first period between 50 ky and the LGM, the period from the HE 1 to the Bølling, and the Allerød-Holocene (Fig 4). The period dated between 50 ky and the LGM is characterized by high proportions of cold climate rodent species, such as *M. gregalis*, *Spermophilus* sp. and *D. torquatus*, whereas species of temperate climate (*G. glis*, *M. (T.) duodecimcostatus*, *A. sylvaticus* and *E. quercinus*) are abundant during the Holocene. The period extending from the HE 1 to the Bølling shows an intermediate situation with the association of both cold and temperate climate rodent species.

Spatial variability in rodent distribution

At the geographic scale of southwestern France, spatial variability in the distribution of temperate versus cold-tolerant rodent species already existed during the Pleistocene. Pyrenean sites that yield Pleistocene fossils of cold-adapted small mammal species are rare and are mainly located on the eastern side of the mountain range, with occurrences of D. torquatus and M. gregalis in level 10 of l'Abeurador [31] (site 9, Fig 6). Spermophilus sp. was identified in la Vache and Conques [42,43] (sites 7 & 8, Fig 6), but was not collected in LGM sites. This observation probably results from a problem of sampling as is presence is attested in the northeastern Iberia during the LGM [68]. In contrast, the colder-climate species retrieved in the western part of the Pyrenean Mountains are only M. (T.) subterraneus and M. oeconomus, of which the latter also had a geographic distribution extending to Spain during the Late Pleistocene [69,70,71]. The two temperate-climate species A. sylvaticus and E. quercinus have been recovered in stratigraphic units dated to the LGM, such as in level IIIA of Taillis-des-Coteaux (Site 33, Fig 6). These two species show a similar distribution, except in the eastern part of Pyrenean Mountains where no sites has yielded *E. quercinus* (Fig 6). To summarize, temperate-climate species seem to exhibit a more limited distribution during the LGM, and they then expand during the HE 1 and the Bølling. Among the cold-climate species, the distribution of M. oeconomus seems

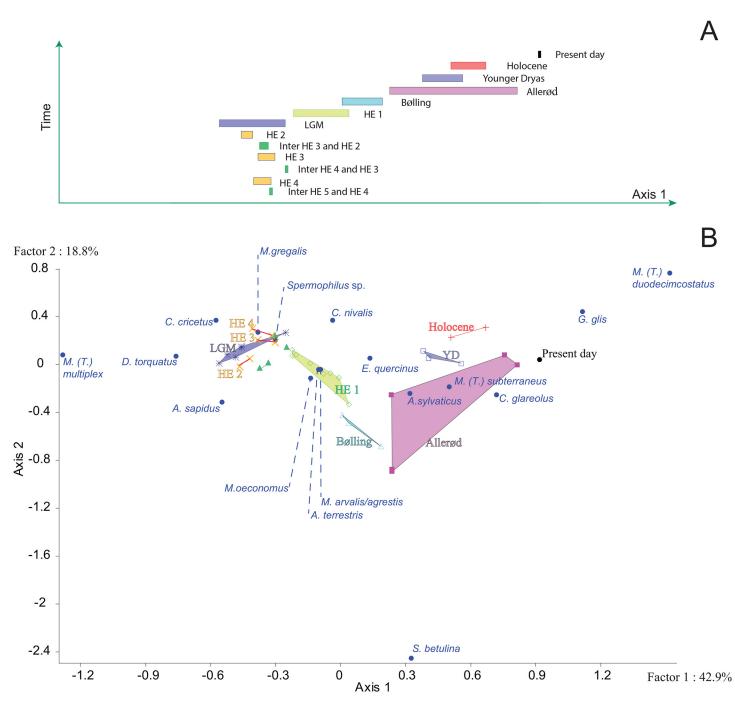


Fig 5. Correspondence analysis based on rodent associations defined for the species (circles) and each time-interval, gathered by following periods. ($^{>}$): periods between Heinrich events 5 and 4; (x): Heinrich events 4 (40.2–38.3 ky BP); ($^{>}$): periods between Heinrich events 4 and 3 (38.3–32.7 ky BP); (x): Heinrich events 3 (32.7–29.0 ky BP); ($^{>}$): periods between Heinrich events 3 and 2 (29.0–26.0 ky BP); (x): Heinrich events 2 (26.0–24.0 ky BP); ($^{>}$): Last Glacial Maximum (24.0–18.0 ky BP); ($^{>}$): Heinrich event 1 (18.0–14.7 ky BP); ($^{>}$): Bølling (14.7–13.7 ky BP); ($^{=}$): Allerød (13.7–12.9 ky BP); ($^{=}$): Younger-Dryas (12.9–11.7 ky BP); (+): Holocene (11.7–10.9 ky BP). Time-intervals constituted by less than three stratigraphic units were excluded from the statistical analysis. See Fig.2 for abbreviations. A) Succession of periods obtained by time-intervals reported against Axis 1. B) Axis 1 reported against the Axis 2.

doi:10.1371/journal.pone.0145600.g005

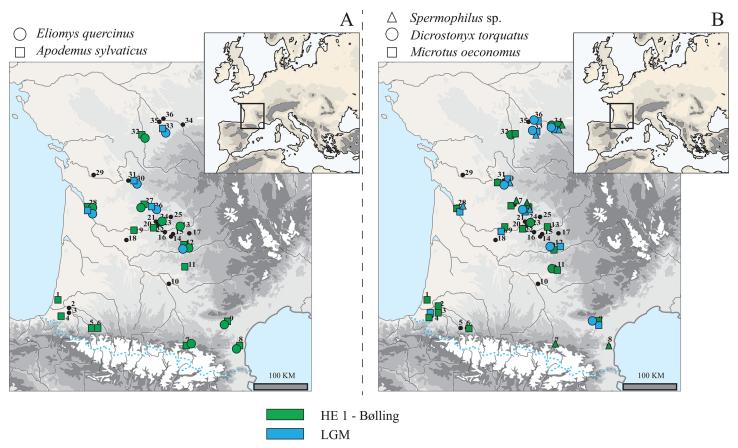


Fig 6. Geographic maps of the occurrences of rodent species in southwestern France during the Last Glacial Maximum (LGM) (in blue) and during the period of Bølling and Heinrich Event 1 (HE1) (in green). A) Occurrences of garden dormouse (*Eliomys quercinus*) and wood mouse (*Apodemus sylvaticus*), temperate-climate species. B) Occurrences of ground squirrel (*Spermophilus* sp.), collared lemming (*Dicrostonyx torquatus*) and root vole (*Microtus oeconomus*), cold-climate species.

doi:10.1371/journal.pone.0145600.g006

PLOS ONE

to stay rather stable, whereas *D. torquatus* distribution apparently contracts. The *Spermophilus* sp. distribution is still questioned and the apparent expansion observed between LGM and Bølling-HE1 may result from a lack of data in this region.

Discussion

Temporal changes in ecosystems

Understanding how ecosystem changes were triggered by short-term events goes far beyond any analysis performed at a single biological or ecological scale [72,73,74,75]. Cross-scale studies based on fossils constitute attractive challenges in order to understand the dynamics of past ecosystems [76,77,78,79,80,81]. Our study investigates the potential impacts on small mammals of rapid and large magnitude climatic changes that took place between 50 and 10 ky BP at the population, species, and community levels.

The occurrence of rodents varied continuously throughout the time span considered (Fig <u>3</u>). The period between 50 and 19 ky BP reveals a relative stability in the structure of rodent communities, with little changes in content of faunal lists on a regional scale. It is possible that this stability might be related to the difficulty in detecting changes because of the relatively small number of sites providing small mammals for study, as well as the large dating errors obtained for the MIS 3. However, these results most likely suggest that rapid climatic events

did not fundamentally modify the communities of small mammals such as rodents (Fig 5), but have nevertheless influenced the presence of some peculiar species in the region. The observed variations correspond to modifications of rodent populations at a local scale, which distributions were extended or reduced in accordance to more or less favorable local climate conditions. Studies of ancient DNA from small and large mammals have revealed, indeed, a far more complex history of faunal population dynamics than would have been predicted otherwise (e.g. [67,82,83,84,85]). Each species responded independently either directly to a given climatic event in agreement with their climatic thresholds at which tolerance levels are exceeded, or indirectly, mediated for example by interspecific interactions with predators, competitors or food sources. For example, in the specific case of D. torquatus, the study of its ancient DNA from specimens sampled in Belgium and England suggests that repeated extinctions of their populations took place during the successive Dansgaard-Oeschger warming events [67]. In addition, this study suggested that the occurrence of *D. torquatus* was extended to the Heinrich events 2 and 3, thus supporting the hypothesis that the arid and cold climatic conditions of these events [8,86,87], facilitated its dispersal during the Late Pleistocene [35,88,89]. It is noteworthy, however, that many species show fluctuations in their relative abundance, which are frequently correlated with climatic events. Such climatic changes may have directly influenced rodent populations or indirectly impacted them through modifications of interspecific biological interactions [75,90,91]. With regard to southwestern France, impacts of rapid climatic changes remained limited enough to preclude any complete renewal of the rodent community because these events either took place within a short time or were of too low a magnitude. The two major shifts observed in the structure of rodent communities took place between the LGM and the HE 1, and between the Bølling and the Allerød (Figs $\underline{3}$ and $\underline{4}$). The former community was mainly composed of cold rodent species while the latter was dominated by temperate species that are still living today in southwestern France. The period dated from HE 1 to Bølling presents an intermediate community constituted by the mix of extinct and extant rodents, therefore forming a rodent community with no modern analogue. It is worth noting that during this period no important break is observed during which all cold-climate species would have disappeared and been replaced by temperate species. On the contrary, the transition was gradual with a succession of faunal changes concerning both temperate and cold-adapted species. At the end of the LGM, when ice caps were retreating, temperate species such as A. sylvaticus and E. quercinus were extending, followed next by both M. (T.) subterraneus and C. glareolus at the Allerød when forests were expanding, and also by G. glis and M. (T.) duodecimcostatus during the Holocene. The collared lemming (D. torquatus) was the first cold species disappearing before the Younger-Dryas event, attesting that the post-LGM climate warming strongly affected this species [67,92]. Other cold-climate species such as M. oeconomus, M. gregalis and Spermophilus sp. have been perturbed by this warming event but survived the Bølling-Allerød period until the Younger-Dryas cooling event, during which they expanded again. This study supports an intermediate position between Clementsian and Gleasonian models [93,94], which notably depend on the scale of analysis. Different communities are clearly separated (Figs 4 and 5), which is in agreement with the Clementsian model, as it predicts a sustainability of the communities that move altogether in order to track favorable climate conditions. However, the biodiversity patterns emphasized in the framework of this study support as well the Gleasonian model predicting that each living organism has its own response to a climatic change in accordance with its tolerance limits. Such a mechanism results in varying rates of adaptation possibly leading to a succession of communities continuously emerging and disappearing over time, communities that can be clearly separated on a large temporal scale [94,95].

In southwestern France, modifications of communities of large mammals began as soon as the end of the LGM with the increasing occurrence of the saiga antelope (*Saiga tatarica*) during

the Heinrich event 1, which was followed by its regional extinction at the beginning of the Bølling period [96,97,98]. However, the modification of such communities most likely operated in one main step, localized at the beginning of the Allerød period. This change is also characterized by the regional extinctions of bison and reindeer populations replaced by temperate species such as red deer (*Cervus elaphus*), wild boar (*Sus scrofa*), aurochs (*Bos primigenius*) and European rabbit (*Oryctolagus cuniculus*) [98,99,100,101,102]. As observed in communities of large mammals, those of small mammals seem to be subject to a noticeable change between the Bølling and Allerød periods. However, communities of small mammals also show a prior change occurring between the LGM and the HE 1. This different response of large mammals to climate changes might be explained by their migratory capacities that allow them to move in geographical areas with more favourable climatic conditions to maintain rather steady–state populations.

Refugia and spatial variations

As mentioned above, the change in rodent communities that took place between the Pleistocene and the Holocene in southwestern France, was not a single abrupt event but a gradual one, throughout a succession of climatic events lasting at least 5,000 years. The dynamics of this faunal succession may be related to two factors: 1) the reaction time, mainly related to the preferential environmental modes of the considered rodent species, and 2) the geographical extension of the colonization phase. It has long been considered that temperate species were only in refugia, also called "macro-refugia" [103], in the three southern Peninsulas during the last glacial period and moved to higher latitudes during the postglacial stage of re-colonization (e.g. [104]). Recently, several studies suggested the possible existence during the glacial period of refugia for temperate species, called "cryptic northern refugia" [105] and "glacial microrefugia" [103], which could have been located at higher latitude in Europe than previously expected [105,106,107], such as in England [106] or in southwestern France [108,109,110]. Our study therefore proposes that many small mammals survived within two refugia in southwestern France, which are as follows:

- 1. Locations restricted in size that locally hosted favorable climatic conditions [106,111] such as the Pyrenean valleys. This region presents the particularity to be separated from the northern part of southwestern France by the Landes of Gascognes, which was at some periods a sandy periglacial desert [112,113], thus potentially limiting faunal migrations and shaping their geographical distributions. The network of valleys could have offered a diversity of local and favorable microclimatic conditions, along with the presence of an altitudinal gradient of the vegetation. Similar interpretations have been already inferred from genetic studies of rodent remains; insects and small mammal populations (e.g. C. glareolus) could have therefore survived in the low altitude areas of the Pyrenean valleys during the Late Pleistocene [114,115]. Moreover, studies of large mammals from different periods of the Late Pleistocene documented similar differential geographical distributions between northern parts of southwestern of France and west-east gradient along the Pyrenean Mountains [11,98,116]. Although the corpus of this study is limited for the Pyrenean region, our study leads to a similar conclusion by highlighting the presence of fewer cold species in the southern part of southwestern France (Fig 6). The important role of Pyrenean valleys is also underscored by the persistence of temperate species such as C. glareolus and most likely M. (T.) subterraneus, which never reached the Ibero-Lusitanian region [117,118,119].
- Refugia forming a mosaic of sparse stands of small populations themselves scattered in multiple regions that have climatic conditions mostly unfavorable but not lethal for the considered species. This second hypothesis has been proposed for trees [120,121] as well as for small temperate and ubiquitous mammals such as the common vole (*M. arvalis*) [122],

which has been regularly identified in archaeological sites from the LGM in association with collared lemmings (*D. torquatus*) (e.g. [29,56]). Indeed the presence of *M. arvalis* remains have been retrieved in all the known Late Pleistocene archaeological sequences in south-western France (Table 1). It is emphasized that this observation is at variance with the predictive distribution models based on the present-day distributions of European rodent species [108]. This spatial mosaic hypothesis of can also be proposed for the two forest-associated rodent species, *A. sylvaticus* and *E. quercinus*, which have few occurrences during the Late Pleistocene (Fig 6). In contrast with *M. arvalis*, these two rodent species had lower densities and probably more patchy distributions [123]. Moreover, this mosaic of refugia facilitates a rapid spread of species as soon as climatic conditions became favorable [105] (Fig 3).

In agreement with some previous studies (e.g. [14,18], the distribution patterns of rodent species both in space and time enforce the hypothesis of a strong climatic control on biodiversity at a regional scale. Indeed, the rapid fluctuations between warming and cold events that punctuated the last glacial period seem to have triggered both floral and faunal dynamics through successive geographic extensions and contractions of their populations.

Concluding Remarks

This study has investigated the dynamics and evolution of rodent communities from southwestern France between 50 and 10 ky BP. The main result concerns the strong control of climatic changes on rodent biodiversity at both the regional and local scales. Other results of interest are as follows:

- The period between 50 and 19 ky BP reveals a relative stability in the structure of rodent communities, with little changes in species occurrences at a regional scale. The rapid climatic changes associated with the Heinrich and Dansgaard-Oeschger events, which punctuated the last glacial period, remained limited enough to preclude any complete renewal of the rodent community. However, these events seem to impact rodent populations at a local scale, extending or contracting populations in accordance to more or less favorable local climate conditions.
- Two major changes in the structure of rodent communities took place between 50 and 10 ky BP. The rodent communities from 50 to 19 ky were mainly composed of cold-climate species, which are no longer present in the region, while the latter ones, from 14.1 ky to present day, were dominated by temperate species that are still found today in southwestern France. The transition between these two types of communities occurred between the HE 1 and the Bølling events and was progressive with a succession of faunal changes concerning both temperate and cold-climate species.
- Small mammals survived within two types of refugia in southwestern France: in small areas that locally hosted favorable climatic conditions; and in mosaics of small populations scattered in multiple regions that have climatic conditions mostly unfavorable but not lethal for the considered species. Such refugia facilitate a rapid spread of species as soon as climatic conditions became favorable.

Supporting Information

S1 Fig. Square roots of the standard error of dates reported against the absolute date values (<u>S1 Table</u>). The line is the regression line obtained using the Reduced Major Axis method, which was also used to calculate the time-intervals reported in <u>S2 Table</u>. Grey circles illustrate the dates for Les Cottés (Vienne) that were excluded from the database used to perform the

linear regression equation (see text "<u>Building a time scale with increasing time-intervals</u>"). In the upper left corner, standard errors of dates are reported against the absolute dates. (EPS)

S2 Fig. Temporal variation of species occurrence in southwestern France during the Late Pleistocene with 95% confidence envelope (grey areas). Rodent species are the following: the garden dormouse (*Eliomys quercinus*), the fat dormouse (*Glis glis*), the wood mouse (*Apodemus sylvaticus*), the bank vole (*Clethrionomys glareolus*), the snow vole (*Chionomys nivalis*), the Mediterranean pine vole (*Microtus (Terricola) duodecimcostatus*), the pine vole (*Microtus (Terricola) subterraneus*) and the southern water vole (*Arvicola sapidus*), the root vole (*Microtus oeconomus*), the ground squirrel (*Spermophilus* sp.), the narrow-headed vole (*Microtus gregalis*) and the collared lemming (*Dicrostonyx torquatus*). Grey intervals indicate the four Heinrich events and the Younger Dryas event. Hatched areas indicate time-intervals with no data. See Fig.2 for abbreviations. (EPS)

S1 Table. Compilation of radiocarbon dates available for the considered archaeological sites. Dates are calibrated at 2σ (95.4%) using OxCal 4.2 and calibration curve IntCal13 [64]. The minimum and maximum values correspond respectively to the 2.5% and 97.5% boundaries of minimum and maximum calibrated age distribution. (DOC)

S2 Table. Time-intervals defined with their standard errors as well as the number of stratigraphic units that cross over them.

(DOC)

S3 Table. Number of stratigraphic units in which each species is present for each timeinterval.

(DOC)

Acknowledgments

The first author of this study was granted by the department of Charente (CG16; France). Authors are grateful to Véronique Laroulandie, Mathieu Langlais and Marie Soressi for giving access to the material and for inviting A.R to study Peyrazet (Lot) and Les Cottés (Vienne). The authors also acknowledge the insightful comments made by Trenton Holliday. The authors would like to thank M. Hernández Fernández and an anonymous reviewer for their constructive remarks that greatly improved this paper.

Author Contributions

Conceived and designed the experiments: AR SM SL ED MJ CL. Performed the experiments: AR SM SL ED MJ CL. Analyzed the data: AR SM SL ED MJ CL. Contributed reagents/materials/analysis tools: AR SM SL ED MJ CL. Wrote the paper: AR SM SL ED MJ CL.

References

- 1. Wolff EW, Chappellaz J, Blunier T, Rasmussen SO, Svensson A. Millennial-scale variability during the last glacial: The ice core record. Quat Sci Rev. 2010; 29: 2828–2838.
- Huber C, Leuenberger M, Spahni R, Flückiger J, Schwander J, Stocker TF, et al. Isotope calibrated Greenland temperature record over Marine Isotope Stage 3 and its relation to CH₄. Earth Planet Sci Lett. 2006; 243: 504–519.

- Steffensen JP, Andersen KK, Bigler M, Clausen HB, Dahl-Jensen D, Fischer H, et al. High-resolution Greenland ice core data show abrupt climate change happens in few years. Science. 2008; 321: 680–684. doi: 10.1126/science.1157707 PMID: 18566247
- 4. Allen JRM, Brandt U, Brauer A, Hubberten HW, Huntley B, Keller J, et al. Rapid environmental changes in southern Europe during the last glacial period. Nature. 1999; 400: 740–743.
- 5. Sánchez-Goñi MF, Cacho I, Turon J, Guiot J, Sierro F, Peypouquet J, et al. Synchroneity between marine and terrestrial responses to millennial scale climatic variability during the last glacial period in the Mediterranean region. Clim Dyn. 2002; 19: 95–105.
- Sánchez-Goñi MF, Landais A, Fletcher WJ, Naughton F, Desprat S, Duprat J. Contrasting impacts of Dansgaard-Oeschger events over a western European latitudinal transect modulated by orbital parameters. Quat Sci Rev. 2008; 27: 1136–1151.
- Wohlfarth B, Veres D, Ampel L, Lacourse T, Blaauw M, Preusser F, et al. Rapid ecosystem response to abrupt climate changes during the last glacial period in western Europe, 40–16 ka. Geology 2008; 36: 407–410.
- Fletcher WJ, Sánchez-Goñi MF, Allen JRM, Cheddadi R, Combourieu-Nebout N, Huntley B, et al. Millennial-scale variability during the last glacial in vegetation records from Europe. Quat Sci Rev. 2010; 29: 2839–2864.
- Genty D, Blamart D, Ouahdi R, Gilmour M, Baker A, Jouzel J, Van-Exter S. Precise dating of Dansgaard-Oeschger climate oscillations in western Europe from stalagmite data. Nature. 2003; 421: 833–837. PMID: 12594510
- Genty D, Combourieu-Nebout N, Peyron O, Blamart D, Wainer K, Mansuri F, et al. Isotopic characterization of rapid climatic events during OIS3 and OIS4 in Villars Cave stalagmites (SW-France) and correlation with Atlantic and Mediterranean pollen records. Quat Sci Rev. 2010; 29: 2799–2820.
- Discamps E, Jaubert J, Bachellerie F. Human choices and environmental constraints: deciphering the variability of large game procurement from Mousterian to Aurignacian times (MIS 5–3) in southwestern France. Quat Sci Rev. 2011; 30: 2755–2775.
- Discamps E. Ungulate biomass fluctuations endured by Middle and Early Upper Paleolithic societies (SW France, MIS 5–3): The contributions of modern analogs and cave hyena paleodemography. Quat Int. 2014; 337: 64–79.
- Chaline J, Brunet-Lecomte P, Campy M. The last glacial/interglacial record of rodent remains from the Gigny karst sequence in the French Jura used for palaeoclimatic and palaeoecological reconstructions. Palaeogeo Palaeoclim Palaeoecol. 1995; 117: 229–252.
- Blois JL, McGuire JL, Hadly EA. Small mammal diversity loss in response to late-Pleistocene climatic change. Nature. 2010; 465: 771–774. doi: 10.1038/nature09077 PMID: 20495547
- Belmaker M, Hovers E. Ecological change and the extinction of the Levantine Neanderthals: implications from a diachronic study of micromammals from Amud Cave, Israel. Quat Sci Rev. 2011; 30: 3196–3209.
- Rofes J, Garcia-Ibaibarriaga N, Aguirre M, Martínez-García B, Ortega L, Zuluaga MC, et al. Combining small-vertebrate, marine and stable-isotope data to reconstruct past environments. Sci Rep. 2016; 5: 14219. http://doi.org/10.1038/srep14219.
- Markova AK, Puzachenko AY, van Kolfschoten T. The North Eurasian mammal assemblages during the end of MIS 3 (Brianskian-Late Karginian-Denekamp Interstadial). Quat Int. 2010: 212; 149–158.
- López-García JM, Blain H-A, Morales JI, Lorenzo C, Bañuls-Cardona S, Cuenca-Bescós G. Smallmammal diversity in Spain during the late Pleistocene to early Holocene: Climate, landscape, and human impact. Geology 2013; 41: 267–270.
- Fernández-García M, López-García JM, Lorenzo C. Palaeoecological implications of rodents as proxies for the Late Pleistocene–Holocene environmental and climatic changes in northeastern Iberia. C R Palevol. In press.
- Chaline J. Les rongeurs au pilori? Analyse critique des reconstitutions paléoécologiques en microthériodontologie. In: Laville H, Renault-Miskovsky J, editors. Approche écologique de l'Homme fossile. Paris; 1977. pp. 77–81. French.
- 21. Hernández Fernández M. Rodent paleofaunas as indicators of climatic change in Europe during the last 125,000 years. Quat Res. 2006; 65: 308–323.
- 22. Heikinheimo H, Fortelius M, Eronen J, Mannila H. Biogeography of European land mammals shows environmentally distinct and spatially coherent clusters. J Biogeogr. 2007; 34: 1053–1064.
- 23. Auffray JC, Renaud S, Claude J. Rodent biodiversity in changing environments. Kasetsart J Nat Sci. 2009; 43: 83–93.
- 24. Prévost MC, Desnoyers J. Note sur les cavernes et les brèches à ossements des environs de Paris. Ann Sci Géol. 1842: 3–11. French.

- 25. Harlé E. Lemming à collier (*Myodes torquatus P*.) de Teyjat (Dordogne). Bull de la Soc Géol Fr. 1906; 6: 11. French.
- 26. Bouchud J. Etude des rongeurs et des oiseaux de l'abri Castanet. SPF. 1952; 49: 267–271. French.
- Simard S. Etude paléontologique et paléoclimatique de la microfaune du Régourdou (Montignac, Dordogne, France). Naturaliste Can. 1968; 95: 1435–1457. French
- Chaline J. Les rongeurs du Pléistocène moyen et supérieur de France. Cahiers de Paléontologie. CNRS, Paris; 1972. French.
- 29. Marquet J-C. Paléoenvironnement et chronologie des sites du domaine Atlantique français d'âge Pléistocène moyen et supérieur d'après l'étude des rongeurs. Les Cahiers de la Claise, Supplément 2, Tours; 1973. French.
- Montuire S, Desclaux E. Palaeoecological analysis of mammalian faunas and environmental evolution in the South of France during the Pleistocene. Boreas 1997; 26: 355–365.
- **31.** Mistrot V. Contribution des micromammifères de la Balma de L'Abeurador à la connaissance de l'évolution des paysages tardiglacaires et holocènes en Languedoc-Roussillon. PhD disseration, Université Paris I Panthéon-Sorbonne; 2001. French.
- Jeannet M. L'environnement tardiglaciaire préalpin: essai de restitution basée sur le potentiel climatique et écologique des microvertébrés. Revue Archéologique de l'Est. 2009a; 58: 5–56. French.
- **33.** Jeannet M. L'écologie quantifiée. Essai de description de l'environnement continental à l'aide des microvertébrés. Préhistoires Méditerranéennes. 2010: 11–34. French.
- Villa P, Sánchez-Goñi MF, Cuenca-Bescós G, Grün R, Ajas A, García Pimienta JC, Lees W. The archaeology and paleoenvironment of an Upper Pleistocene hyena den: An integrated approach. J Archaeol Sci. 2010; 37: 919–935.
- Royer A, Lécuyer C, Montuire S, Escarguel G, Fourel F, Mann A, Maureille B. Late Pleistocene (MIS 3–4) climate inferred from micromammal communities and δ¹⁸O of rodents from Les Pradelles, France. Quat Res. 2013; 80: 113–124.
- 36. Royer A. Étude paléoenvironnementale et paléoclimatique du Pléistocène supérieur du Sud-Ouest de la France, à partir d'analyses comparées d'associations fauniques et de biogéochimies effectuées sur les micromammifères. PhD dissertation, Ecole Pratique des Hautes Études; 2013. French.
- **37.** Le Louarn H, Quéré JP. Les rongeurs de France: faunistique et biologie. Editions Quae; 2003. French.
- Eastham A. La microfaune. In: Straus LG, Editor. Les derniers chasseurs de rennes du monde pyrénéen. L'abri Dufaure: un gisement tardiglaciaire en Gascogne. Mémoire 22. SPF, Paris; 1995. pp. 235– 246. French.
- Eastham A. Les oiseaux et la microfaune. In: Chauchat C, Editor. L'habitat magdalénien de la grotte du Bourrouilla à Arancou (Pyrénées-Atlantiques). Gallia Préhistoire; 1999. pp. 113–127. French.
- Clot A, Omnès J. Premiers datages radiocarbone du Magdalénien des Hautes-Pyrénées. Bull SPF. 1979; 76: 324–337. French.
- **41.** Clot A, Brochet G, Chaline J, Desse G, Evin J, Granier J, et al. Faune de la grotte préhistorique du bois de Cantet (Espèche, Hautes-Pyrénées, France). Munibe 1984; 36: 33–50. French.
- 42. Pailhaugue N. La faune de la salle Monique. In: Clottes J, Delporte H, Editors. La grotte de La Vache (Ariège): Fouilles Romain Robert. Volume 1: Les occupations du Magdalénien. CTHS / RMN, Paris; 2003. pp. 73–140. French.
- **43.** Desclaux E. Les micromammifères de la grotte des Conques. In: Baills H, Editor. Les Conques: des chasseurs magdaléniens et leur territoire. Service de Préhistoire, Liège; 2003. pp. 222. French.
- **44.** Bouchud P, Bouchud J. La microfaune de l'abri sous roche de Fontalès, près Saint-Antonin (Tarn-et-Garonne). Bull Société d'Études et de Recherches Préhistoriques. 1957; 7: 13–15. French.
- 45. Jeannet M. La microfaune d'Orniac–Les Peyrugues (Lot). Essai d'écologie quantifiée et chronologie relative. Bull Préhistoire du Sud-Ouest. 2009c; 17: 179–197. French
- 46. Marquet JC. Paléoenvironment et chronologie des sites du domaine Atlantique français d'âge Pléistocene moyen et supérieur d'après l'étude des rongeurs. PhD dissertation. Université de Dijon; 1989. French.
- 47. Champagne F, Espitalié R, Beckouche S, Champagne C, Laville H, Marquet J-C, et al. Le Piage, site préhistorique du Lot. Société Préhistorique Française, Paris; 1981. French.
- Coulonges L. Magdalénien et Périgordien post-glaciaires: la grotte de la Borie del Rey (Lot-et-Garonne). Gallia Préhistoire. 1963; 6: 1–29. French.
- 49. Oppliger J. Les micromammifères (*Chiroptera*, *Insectivora* et *Rodentia*) comme indicateurs de l'environnement au Tardiglaciaire et à l'Holocène: le cas du Moulin du Roc (Saint-Chamassy, Dordogne,

France). Master dissertation, Département d'Anthropologie et d'Ecologie de l'Université de Genève; 2008. French.

- Bouchud J. Etude de la faune de l'Abri Pataud. In: Movius HL, Editor. Excavation of the Abri Pataud, Les Eyzies (Dordogne). Peabody Museum of Archaeology and Ethnology, Cambridge, Massachusetts; 1975. pp. 69–153.
- 51. Delluc B, Delluc G, Chaline J, Evin J, Galinat B, Leroi-Gourhan A, et al. La grotte ornée de Comarque à Sireuil (Dordogne). Gallia Préhistoire 1981; 24: 1–97. French.
- 52. Bouchud J. II. La faune et sa signification climatique. Gallia Préhistoire 1968; 11: 113–121. French.
- 53. Chaline J. Les rongeurs du Bois-du-Roc (près de la Rochefoucauld, Charente). Bull Association Française pour l'Étude du Quat. 1965; 3–4: 243–244. French.
- 54. Marquet J-C. Reconstruction du climat et de l'environnement du site du Bois-Ragot à Gouex d'après l'étude des rongeurs. In: Chollet A, Dujardin V, Editors. La grotte du Bois-Ragot à Gouex (Vienne): Magdalénien et Azilien: essais sur les hommes et leurs environnements. SPF, Paris; 2005. pp. 373–384. French.
- 55. Jeannet M. La microfaune: répartition et environnement. In: Primault J, Airvaux J, Brou L, Gabilleau J, Griggo C, Delfour G, et al, Editors. La grotte du Taillis des Coteaux, Antigny (Vienne). Rapport intermédiaire de la fouille programmée pluri-annuelle 2009–2011; 2009b. pp. 105–126. French.
- Jeannet M. La grotte du Taillis des Coteaux à Antigny (Vienne). Taphonomie et paléo-environnement selon les microvertébrés. Bilan scientifique. Région Poitou-Charentes de 2011, 2001: 304–313. French.
- 57. Allain J, Desbrosse R, Kozlowski JK, Rigaud A, Jeannet M, Leroi-Gourhan A. Le Magdalénien à navettes. Gallia Préhistoire. 1985; 28: 37–124. French.
- Saint-Girons M-C. Les mammifères de France et du Bénélux (faune marine exceptée). Doin, Paris; 1973. French.
- 59. Chaline J, Baudvin H, Jammot D, Saint-Girons MC. Les proies des rapaces. Doin, Paris; 1974. French.
- Aguilar J-P, Pélissié T, Sigé B, Michaux J. Occurrence of the Stripe Field Mouse lineage (*Apodemus agrarius* Pallas 1771; Rodentia; Mammalia) in the Late Pleistocene of southwestern France. C R Palevol. 2008; 7:217–225.
- Brugal J-P, Bridault A, Guadelli J-L, Vigne J-D. Distribution des grands mammifères en France aux deux derniers extrêmes climatiques (18 ka et 8 ka). In: Haesaerts P, Damblon F, Editors. Sessions générales et posters. Section 3: Paléoécologie. British archaeological Reports—International Series; 1271 / Congrès UISPP; 2004. pp. 39–48. French.
- 62. Rasmussen SO, Bigler M, Blockley SP, Blunier T, Buchardt SL, Clausen HB, et al. A stratigraphic framework for abrupt climatic changes during the Last Glacial period based on three synchronized Greenland ice-core records: refining and extending the INTIMATE event stratigraphy. Quat Sci Rev. 214; 106: 14–28.
- Talamo S, Soressi M, Roussel M, Richards M, Hublin J-J. A radiocarbon chronology for the complete Middle to Upper Palaeolithic transitional sequence of Les Cottés (France). J Archaeol Sci. 2012; 39: 175–183.
- Reimer P, Bard E, Bayliss A, Beck J, Blackwell P, Bronk Ramsey C, et al. IntCal13 and Marine13 Radiocarbon Age Calibration Curves 0–50,000 Years cal BP. Radiocarbon 2013; 55: 1869–1887.
- **65.** Sokal RR, Rohlf FJ. Biometry: The Principles and Practice of Statistics in Biological Research. W.H. Freeman, San Francisco; 1995.
- 66. Hammer Ø, Harper DAT, Ryan PD. PAST: paleontological statistics software package for education and data analysis. Palaeontol. Electron. 2001; 4 (1): 9.
- Brace S, Palkopoulou E, Dalén L, Lister AM, Miller R, Otte M, et al. Serial population extinctions in a small mammal indicate Late Pleistocene ecosystem instability. PNAS 2012; 109: 20532–20536. doi: 10.1073/pnas.1213322109 PMID: 23185018
- 68. López-García JM, Soler N, Maroto J, Soler J, Alcalde G, Galobart À, et al. Palaeoenvironmental and palaeoclimatic reconstruction of the Latest Pleistocene of L'Arbreda Cave (Serinyà, Girona, north-eastern Iberia) inferred from the small-mammal (insectivore and rodent) assemblages. Palaeogeo. Palaeoclim. Palaeoecol. 2015; 435: 244–253.
- 69. Cuenca-Bescós G, Straus LG, González Morales MR, García Pimienta JC. The reconstruction of past environments through small mammals: from the Mousterian to the Bronze Age in El Mirón Cave (Cantabria, Spain). J Archaeol Sci. 2009; 36: 947–955.
- 70. Cuenca-Bescós G, Rofes J, López-García JM, Blain H-A, De Marfá RJ, Galindo-Pellicena MA, et al. Biochronology of Spanish Quaternary small vertebrate faunas. Quat Int. 2010; 212: 109–119.

- López-García JM, Blain H-A, Cuenca-Bescós G, Ruiz-Zapata MB, Dorado-Valiño M, Gil-García MJ, et al. Palaeoenvironmental and palaeoclimatic reconstruction of the latest Pleistocene of El Portalón site, Sierra de Atapuerca, northwestern Spain. Palaeogeo. Palaeoclim. Palaeoecol. 2010; 292: 453– 464.
- 72. Allen TFH, Starr TB. Hierarchy: perspectives for ecological complexity. University of Chicago Press, Chicago; 1982.
- **73.** O'Neill RV, DeAngelis DL, Waide JB, Allen TFH. A hierarchical concept of ecosystems. Princeton University Press, Princeton, New Jersey; 1986.
- 74. Wiens JA. Spatial scaling in ecology. Funct Ecol. 1989; 3: 385–397.
- Levin SA. The problem of pattern and scale in ecology: the Robert H. MacArthur award lecture. Ecology 1992; 73: 1943–1967.
- Jablonski D, Sepkoski JJ. Paleobiology, community ecology, and scales of ecological pattern. Ecology 1996; 77: 1367–1378. PMID: <u>11539425</u>
- Escarguel G, Legendre S, Sigé B. Unearthing deep-time biodiversity changes: The Palaeogene mammalian metacommunity of the Quercy and Limagne area (Massif Central, France). C R Geosci. 2008; 340: 602–614.
- **78.** Forcino FL, Stafford ES, Leighton LR. Perception of paleocommunities at different taxonomic levels: How low must you go? Palaeogeo. Palaeoclim. Palaeoecol. 2012; 365–366: 48–56.
- Hernández Fernández M, Cantalapiedra JL, Gómez Cano AR. Plio-Pleistocene climatic change had a major impact on the assembly and disassembly processes of Iberian rodent communities. Palaeobiodiv Palaeoenv. 2015; 95: 373–386.
- Jackson ST, Blois JL. Community ecology in a changing environment: Perspectives from the Quaternary. PNAS. 2015; 112: 4915–4921. doi: 10.1073/pnas.1403664111 PMID: 25901314
- Maguire KC, Nieto Lugilde D, Fitzpatrick MC, Williams JW, Blois JL. Modeling species and community responses to past, present, and future episodes of climatic and ecological change. Annu Rev Ecol Evol Syst. 2015; 46: 343–368.
- Leonard JA, Wayne RK, Cooper A. Population genetics of Ice Age brown bears. PNAS. 2000; 97: 1651–1654. PMID: <u>10677513</u>
- Hadly EA, Ramakrishnan U, Chan YL, van Tuinen M, O'Keefe K, Spaeth PA, Conroy C J. Genetic Response to Climatic Change: Insights from Ancient DNA and Phylochronology. PLoS Biol. 2004; 2: e290. doi: <u>10.1371/journal.pbio.0020290</u> PMID: <u>15361933</u>
- Valdiosera CE, García-Garitagoitia JL, Garcia N, Doadrio I, Thomas MG, Hänni C, et al. Surprising migration and population size dynamics in ancient Iberian brown bears (*Ursus arctos*). PNAS. 2008; 105: 5123–5128. doi: <u>10.1073/pnas.0712223105</u> PMID: <u>18347332</u>
- Hofreiter M, Stewart J. Ecological change, range fluctuations and population dynamics during the Pleistocene. Curr Biol. 2009; 19: R584–R594. doi: 10.1016/j.cub.2009.06.030 PMID: 19640497
- Bertran P, Andrieux E, Antoine P, Coutard S, Deschodt L, Gardère P, et al. Distribution and chronology of Pleistocene permafrost features in France: Database and first results. Boreas 2013a; 43: 699– 711.
- Sitzia L. Chronostratigraphie et distribution spatiale des dépôts éoliens Quaternaire du Bassin Aquitain. PhD dissertation, Université de Bordeaux 1; 2014. French.
- Kowalski K. Lemmings (Mammalia, Rodentia) as indicators of temperature and humidity in the European Quaternary. Act Zool Cracoviensia. 1995; 38: 85–94.
- Van Kolfschoten T. On the application of fossil mammals to the reconstruction of the palaeoenvironment of northwestern Europe. Act Zool Cracoviensia. 1995; 38: 73–84.
- **90.** Perry DA, Borchers JG, Borchers SL, Amaranthus MP. Species migrations and ecosystem stability during climate change: the belowground connection. Conserv Biol. 1990; 4: 266–274.
- Leonard JA, Vilà C, Fox-Dobbs K, Koch PL, Wayne RK, Van Valkenburgh B. Megafaunal extinctions and the disappearance of a specialized wolf ecomorph. Curr Biol. 2007; 17: 1146–1150. PMID: <u>17583509</u>
- 92. Prost S, Smirnov N, Fedorov VB, Sommer RS, Stiller M, Nage D, et al. Influence of climate warming on arctic mammals? New insights from ancient DNA studies of the collared lemming *Dicrostonyx torquatus*. PLoS ONE 2010; 5: e10447. doi: <u>10.1371/journal.pone.0010447</u> PMID: <u>20523724</u>
- 93. Clements FE. Plant succession. Carnegie Institution of Washington, Washington; 1916
- Gleason HA. The individualistic concept of the plant association. Bull Torrey Bot Club. 1926; 53: 7– 26.

- 95. FAUNMAP Working Group, Graham RW, Lundelius EL, Graham MA, Schroeder EK, Toomey RS. Spatial response of mammals to late Quaternary environmental fluctuations. Science 1996; 272: 1601–1606. PMID: <u>8662471</u>
- 96. Delpech F. Le temps de l'Antilope saïga. In: Mohen J-P, Editor. Le temps de la Préhistoire [23e Congrès Préhistorique de France, Paris, Cité des sciences de la Villette, 3–6 novembre 1989]. SPF, Paris, 1989. pp. 48–49. French.
- Costamagno S. Exploitation de l'Antilope saïga au Magdalénien en Aquitaine. Paléo. 2001; 13: 111– 128. French.
- Langlais M, Costamagno S, Laroulandie V, Pétillon J-M, Discamps E, Mallye J-B, et al. The evolution of Magdalenian societies in South-West France between 18,000 and 14,000 calBP: Changing environments, changing tool kits. Quat Int. 2012; 272–273: 138–149.
- 99. Delpech F, Donard E, Gilbert A, Guadelli J-L, Le Gall O, Martini-Jacquin A, et al. Contribution à la lecture des paléoclimats quaternaires d'après les données de la paléontologie en milieu continental. Quelques exemples de flore et de faune d'Ongulés pris dans le Pléistocène supérieur. Cahiers du Quaternaire n° spécial. 1983: 165–177. French.
- Delpech F. Biomasse d'Ongulés au Paléolithique et inférences sur la démographie. Paléo. 1999; 11: 19–42. French.
- 101. Costamagno S. L'exploitation des Ongulés au Magdalénien dans le Sud de la France. In: Costamagno S, Laroulandie V, Editors. Mode de vie au Magdalénien: apports de l'Archéozoologie. Colloque 6.4, actes du XIVe Congrès UISPP, Liège, 2001. BAR Oxford; 2003. pp. 73–88. French.
- 102. Costamagno S, Laroulandie V, Langlais M, Cochard D. (2009). Exploitation du monde animal sur le versant nord des Pyrénées au Tardiglaciaire. In: Fullola Pericot JM, Valdeyron N, Langlais M, Editors. Les Pyrénées et leurs marges durant le Tardiglaciaire. Mutations et filiations technoculturelles, évolutions paléo-environnementales. Actes du XIV ème colloque international d'archéologie de Puigcerda, novembre 2006, Hommages à Georges Laplace. Institut d'Estudis Ceretans, 2009. pp. 185–209. French.
- 103. Rull V. On microrefugia and cryptic refugia. J Biogeogr. 2010; 37: 1623–1625.
- 104. Hewitt GM. Post-glacial re-colonization of European biota. Biol J Linnean Soc. 1999; 68: 87–112.
- 105. Stewart JR, Lister AM, Barnes I, Dalén L. Refugia revisited: individualistic responses of species in space and time. PNAS 2010; 277: 661–671.
- **106.** Stewart JR, Lister AM. Cryptic northern refugia and the origins of the modern biota. Trends Ecol Evol. 2001; 16: 608–613.
- 107. Bennett KD, Provan J. What do we mean by 'refugia'? Quat. Sci. Rev. 2008; 27: 2449–2455.
- **108.** Fløjgaard C, Normand S, Skov F, Svenning J-C. Ice age distributions of European small mammals: insights from species distribution modelling. J Biogeogr. 2009; 36: 1152–1163.
- Sommer RS, Fahlke JM, Schmölcke U, Benecke N, Zachos FE. Quaternary history of the European roe deer Capreolus capreolus. Mamm Rev. 2009; 39: 1–16.
- 110. Sommer RS, Nadachowski A. Glacial refugia of mammals in Europe: evidence from fossil records. Mamm Rev. 2006; 36: 251–265.
- 111. Rull V. Microrefugia. J Biogeogr. 2009; 36: 481–484.
- 112. Bertran P, Allenet G, Gé T, Naughton F, Poirier P, Sánchez Goñi MAF. Coversand and Pleistocene palaeosols in the Landes region, southwestern France. J Quat Sci. 2009; 24: 259–269.
- Bertran P, Sitzia L, Banks WE, Bateman MD, Demars P-Y, Hernandez M, et al. The Landes de Gascogne (southwest France): periglacial desert and cultural frontier during the Palaeolithic. J Archaeol Sci. 2013b; 40: 2274–2285.
- 114. Schmitt T, Haubrich K. The genetic structure of the mountain forest butterfly Erebia euryale unravels the late Pleistocene and postglacial history of the mountain coniferous forest biome in Europe. Mol Ecol. 2008; 17: 2194–2207. doi: 10.1111/j.1365-294X.2007.03687.x PMID: 18266631
- 115. Deffontaine V, Ledevin R, Fontaine M-C, Quéré J-P, Renaud S, Libois R, Michaux JR. A relict bank vole lineage highlights the biogeographic history of the Pyrenean region in Europe. Mol Ecol. 2009; 18: 2489–2502. doi: 10.1111/j.1365-294X.2009.04162.x PMID: 19389172
- Delpech F, Grayson DK, Rigaud J-P. Biostratigraphie et paléoenvironnements du début du Würm récent d'après les grands mammifères de l'abri du Flageolet I (Dordogne, France). Paléo. 2000; 12: 97–126. French.
- Brunet-Lecomte P. La répartition géographique des campagnols souterrains (Arvicolidae, Rodentia) au Quaternaire en Europe occidentale. Mammalia. 1989; 53: 605–620. French.

- Cuenca-Bescós G, Laplana C, Canudo JI. Biochronological implications of the Arvicolidae (Rodentia, Mammalia) from the Lower Pleistocene hominid-bearing level of Trinchera Dolina 6 (TD6, Atapuerca, Spain). J Hum Evol. 1999; 37: 353–373. PMID: <u>10496992</u>
- 119. Kowalski K. Pleistocene rodents of Europe. Folia Quaternaria—Polska Akademia Umiejetnosci, Kraków; 2001.
- **120.** Magri D. Persistence of tree taxa in Europe and Quaternary climate changes. Quat Int. 2010; 219: 145–151.
- 121. Magri D, Vendramin GG, Comps B, Dupanloup I, Geburek T, Gömöry D, et al. A new scenario for the Quaternary history of European beech populations: palaeobotanical evidence and genetic consequences. New Phytol. 2006; 171: 199–221. PMID: <u>16771995</u>
- 122. Tougard C, Renvoisé E, Petitjean A, Quéré J-P. New insight into the colonization processes of common voles: inferences from molecular and fossil evidence. PLoS ONE. 2008; 3: e3532. doi: <u>10.1371/journal.pone.0003532</u> PMID: 18958287
- 123. Royer A, Lécuyer C, Montuire S, Primault J, Fourel F, Jeannet M. Summer air temperature, reconstructions from the last glacial stage based on rodents from the site Taillis-des-Coteaux (Vienne), Western France. Quat. Res. 2014; 82: 420–429.