

Breed Locally, Disperse Globally: Fine-Scale Genetic Structure Despite Landscape-Scale Panmixia in a Fire-Specialist

Jennifer C. Pierson¹xx, Fred W. Allendorf², Pierre Drapeau³, Michael K. Schwartz⁴

1 Wildlife Biology Program, University of Montana, Missoula, Montana, United States of America, 2 Division of Biological Sciences, University of Montana, Missoula, Montana, United States of America, 3 Centre d'étude de la forêt (CEF), Département des sciences biologiques, Université du Québec à Montréal, Montréal, Québec, Canada, 4 United States Forest Service, Rocky Mountain Research Station, Missoula, Montana, United States of America

Abstract

An exciting advance in the understanding of metapopulation dynamics has been the investigation of how populations respond to ephemeral patches that go 'extinct' during the lifetime of an individual. Previous research has shown that this scenario leads to genetic homogenization across large spatial scales. However, little is known about fine-scale genetic structuring or how this changes over time in ephemeral patches. We predicted that species that specialize on ephemeral habitats will delay dispersal to exploit natal habitat patches while resources are plentiful and thus display fine-scale structure. To investigate this idea, we evaluated the effect of frequent colonization of ephemeral habitats on the fine-scale genetic structure of a fire specialist, the black-backed woodpecker (*Picoides arcticus*) and found a pattern of fine-scale genetic structure. We then tested for differences in spatial structure between sexes and detected a pattern consistent with male-biased dispersal. We also detected a temporal increase in relatedness among individuals within newly burned forest patches. Our results indicate that specialist species that outlive their ephemeral patches can accrue significant fine-scale spatial structure that does not necessarily affect spatial structure at larger scales. This highlights the importance of both spatial and temporal scale considerations in both sampling and data interpretation of molecular genetic results.

Citation: Pierson JC, Allendorf FW, Drapeau P, Schwartz MK (2013) Breed Locally, Disperse Globally: Fine-Scale Genetic Structure Despite Landscape-Scale Panmixia in a Fire-Specialist. PLoS ONE 8(6): e67248. doi:10.1371/journal.pone.0067248

Editor: Don A. Driscoll, The Australian National University, Australia

Received February 12, 2013; Accepted May 14, 2013; Published June 25, 2013

Copyright: © 2013 Pierson et al. This is an open-access article distributed under the terms of the Creative Commons Attribution License, which permits unrestricted use, distribution, and reproduction in any medium, provided the original author and source are credited.

Funding: Funding for this project was provided by Montana Fish, Wildlife and Parks, Bureau of Land Management, Glacier National Park, The Glacier Fund, U.S.D.A. Forest Service, Y2Y Science Grants and Wilburforce Foundation, McIntire-Stennis Cooperative Research Program, National Center for Landscape Fire Analysis, Northwest Scientific Association and Five Valleys Audubon. Support for J. Pierson was provided by the American Association of University Women, P.E.O. Scholar Award, National Science Foundation and The University of Montana. Financial support for the Grands Jardins study was provided by the Fonds québécois de recherche sur la nature et les technologies (FQRNT) – Programme Action concertée – Fonds Forestier, Grand Jardins Provincial Park, and a Natural Science and Engineering Research Council of Canada (NSERC) Discovery Grant (P. Drapeau). The authors received the Alberta Samples from Shawna Pelech. The funders had no role in study design, data collection and analysis, decision to publish, or in preparation of the manuscript.

Competing Interests: The authors have declared that no competing interests exist.

- * E-mail: jencpierson@gmail.com
- ¤ Current address: CSIRO Black Mountain Site, Canberra, ACT, Australia

Introduction

The genetic structure of metapopulations is driven by habitat quality within patches, which influences the demographic success of a species, and movement of individuals, or gene flow, among habitat patches [1]. Species adapted to early successional habitats have evolved with natural disturbance regimes that create dynamic spatial and temporal patterns of ephemeral habitat patches. Disturbance-dependent species may fit into a habitat-tracking metapopulation framework [2] where organisms track habitat through space and time [3,4]. However, highly ephemeral habitats add a layer of complexity that leads to unclear predictions regarding the spatial genetic structure of disturbance-dependent species because the spatial context of habitat patches is constantly changing.

For a dynamic metapopulation, large-scale genetic structure will be the result of patterns of frequent colonization and extinction of patches and how that varies in space and time. Frequent colonization of habitat patches can increase or decrease the amount of divergence among occupied patches depending on the source of the propagules [5,6]. Highly ephemeral habitats, such as burned forest, represent a situation where both the source and destination of colonists vary in space and time. Giles and Goudet [7] examined the genetic metapopulation structure of an early successional plant, *Silene dioca*, and found temporal variation in the amount of genetic divergence among populations, with generally 'young' and 'old' populations being more divergent than populations of an intermediate age. While other previous research has shown that rapid habitat turnover can result in genetic homogenization across large spatial scales [8].

Little is known about the effects of ephemeral habitat patches on fine-scale genetic structure, or on changes in fine-scale structure through time. Patterns of fine-scale genetic structure can result from an individual's behavior within patches such as the presence of juveniles prior to natal dispersal, variation in reproductive success among individuals in the population, and general patterns of natal and breeding dispersal including sex-biased dispersal and dispersal distance [9–12].

In habitat-tracking metapopulations, once an area is colonized, fine-scale genetic structure can build during the time the habitat is

occupied due to the presence of family groups, limited dispersal distance, and timing of natal dispersal by juveniles. Large-scale genetic structure tends to reflect the long-term genetic signatures of these individual behaviors. That is, over time, individuals that depend on natural disturbances to create habitat will colonize, occupy and leave patches for new ones and the result of this behavior at the large scale will be reflected in the large-scale genetic structure. Fine-scale genetic structure within these recently 'created' habitat patches will reflect more recent behaviors by individuals occupying the current patches such as the distance the individual travelled to colonize the patch and the dispersal behavior of their offspring. Dispersal is often sex-biased [13] and long-distance dispersal by only one sex can reduce the amount of genetic spatial structure detected despite a limited dispersal distance by one sex.

Wildfire has historically been the dominant force responsible for shaping numerous landscapes in both the western and boreal forests of North America. Consequently, many species are adapted to, and some are even dependent on, living in these early successional, postfire habitats. In North America, the black-backed woodpecker (Picoides arcticus) is perhaps the most commonly cited example of a fire specialist [14-17]. Black-backed woodpeckers live six to eight years, yet they only occupy fire-disturbed areas for three to five years after fire [15,18-20]. Peak woodpecker densities occur two to four years following a burn [17,19], which corresponds to high wood-boring beetle (Coeloptera: Buprestidae and Cerambycidae) densities which are their primary food source [15]. Because black-backed woodpeckers are so highly specialized to postfire habitat [16], connectivity among 'older' habitat patches (≈ 4 year-old) and 'young' (≈ 1 year-old) postfire patches may be necessary for population persistence.

While black-backed woodpeckers have been documented in unburned areas such as beetle-killed stands, nest success tends to be extremely high (80–100%) in areas that have burned at moderate to high severity [19,20] and tends to be much lower in unburned areas (44–78%; [21]). Postfire habitats may act as source habitats [22] by increasing reproductive rates and reducing mortality rates resulting in more individuals available to contribute to immigration and emigration. In particular, juvenile survival may be markedly higher if juveniles delay dispersal and remain near their natal territory while the habitat patch has plentiful resources. Nappi and Drapeau [17] suggest that regions with high fire frequency can serve as 'regional sources' for areas with lower fire frequency.

In previous research, we found black-backed woodpeckers had very low genetic differentiation among patches at extremely large spatial scales (>3500 km). In addition, male and female blackbacked woodpeckers likely have different dispersal behaviors in terms of crossing large inhospitable habitats such as grasslands [8]. While extremely long distance dispersal could create a pattern of low genetic differentiation [23], it is likely most birds disperse shorter distances when colonizing newly burned patches. Our goals in this study were to use molecular genetic data to assess the fine-scale genetic structure of black-backed woodpeckers, and to examine the scale at which burned habitats may serve as source habitats. Specifically, we set out to answer the following questions: 1) is there fine-scale genetic structure as a result of limited dispersal distance, 2) is the pattern of fine-scale genetic structure consistent between males and females, 3) is there a signal of increased genetic relatedness within burned patches, and 4) does genetic relatedness within burned patches increase over time?

Methods

Ethics Statement

All necessary permits were obtained for the described study, which complied with all relevant regulations. This work was conducted with approval from The University of Montana's Institutional Animal Care and Use Committee, United States Fish and Wildlife Service, Montana Fish, Wildlife and Parks, Oregon Department of Fish and Wildlife, and South Dakota Department of Game, Fish, and Parks. Samples were collected on public land in the US and Canada and necessary permissions were granted from Glacier National Park, Jasper National Park, Grands Jardins Park and the US Forest Service.

Sample Collection and Analysis

A full description of sampling protocols, DNA extraction, genotyping protocols and analyses can be found in Pierson et al. [8].

To assess fine-scale structure within and among burned areas, two field locations in western Montana (Missoula: MSLA and Glacier: GL) were identified that had three burned areas within 50 km of each other (Figure S1 in Supporting Information; BLM: Black Mountain fire, BM: Boles Meadow fire, FC: Fish Creek fire, RB: Robert fire, WC: Wedge Canyon fire, TR: Trapper fire). These areas ranged in size from approximately 4,000 to 16,000 hectares and burned in 2003. Sampling occurred between 2004 and 2007. In addition, samples were collected as part of a larger scale study in Alberta, Idaho, Oregon, South Dakota, and Eastern Canada (Figure S1 in Supporting Information; [8]). Only samples collected within five years after an area burned are included in these analyses.

Adult woodpeckers were captured at the nest site during the nestling stage to reduce the chance of nest abandonment caused by disturbance during the incubation stage. Birds were captured using either hoop nets placed over the entrance of the cavity after the adult had entered, or with mist nets targeting birds flying to the nest cavity. While both adults were sampled when possible, attempts were made to only capture one adult per day to minimize disruption of food delivery to young. Blood was collected from the brachial vein and/or 5–10 small back feathers were collected, birds were weighed and marked with a unique color-band combination and then released. Latitude and longitude of the nest locations were recorded.

Briefly, we used the following nine microsatellite loci: C111, C115, D118, [24]; RCW4 (added tail), RCW5, (Mullins and Haig pers. comm.); DIU3, DIU4, [25]; HrU2, [26]; Lox4, [27]. Expected heterozygosity was calculated in GDA (version 1.1; [28]) and allelic richness ($A_{\rm R}$) and F_{IS} were calculated in FSTAT.

Fine-scale Genetic Structure

We performed global spatial autocorrelation analyses to test within-patch dispersal patterns [29,30] using GenAlEx6 [31]. Global autocorrelation analysis is a multivariate approach that can detect a spatial pattern generated by multiple loci simultaneously [29]. This approach calculates a genetic autocorrelation coefficient (r) for a specified set of distance classes (in this case, classes of even sample sizes). Significant spatial structure is measured using both bootstrapping and permutation tests as described in Peakall et al. [32]. We used bootstrapping (n = 999) to calculate 95% error bars around the estimate of r and assumed class significance when the error bar did not cross zero, which is considered a conservative approach [31]. Permutation tests (n = 999) were used to calculate a 95% confidence envelope and significance was assumed when the estimate of r fell outside the confidence envelope around the null

hypothesis of r=0. Permutation tests provide a robust estimate of significance when sample sizes are small because they use the entire data set [31].

We initially conducted a global spatial autocorrelation (GSA) that included all samples across the study and divided the sample into bins of even sample sizes to determine the largest spatial scale over which genetic structure (autocorrelation between genetic and geographic distance matrices) could be detected among individuals. We then created frequency distributions of the distances among individuals within approximately 225 km of each other, the maximum distance at which structure was detected, and conducted a GSA using variable distance classes based on the peaks of these multimodal distributions [33]. We tested for sexbiased dispersal patterns by performing GSA analyses on males and females separately [34]. We then tested whether male and female dispersal patterns were significantly different by performing a heterogeneity test to determine whether their correlograms were more different than could be expected by chance [35].

We used two different approaches to assess whether family groups may be present within burned areas. Only samples from burned areas in which at least 10 individuals were sampled over the course of the study were included in these analyses. First, we employed a two-dimensional local spatial autocorrelation (2D LSA) using Genalex6 which calculates a local autocorrelation (b) for each focal point and a specified subset of n neighboring points. We calculated a 2D LSA for the five nearest neighbors and permutation tests were used to calculate if the local autocorrelation was significantly larger than expected by chance. While multiple comparisons are involved in this type of analyses, Bonferroni corrections are not necessary because we are only looking at a small, specific subset of points [31], therefore we used a P = 0.05 to indicate significant lr values. Next, we calculated mean genetic relatedness [36] within each burned area and performed permutations (999) to determine the range of genetic relatedness that would be expected within burned areas by chance. We then calculated mean genetic relatedness among all individuals included in the analysis as a comparison of overall relatedness among individuals. These analyses were performed using Genalex6.

To assess if relatedness increased over time, as expected if juveniles remained near the natal territory for the first few years after an area burned, we calculated mean genetic relatedness within each burned patch for three consecutive years. We took a cumulative approach by first estimating mean genetic relatedness of individuals sampled the first year, then estimated mean genetic relatedness of individuals sampled in both the first and second year (year 2), and finally pooled all samples from three consecutive years (year 3) and estimated mean genetic relatedness. We then visualized these estimates to assess if there was an increase in genetic relatedness indicated over time. Due to the small number of years and sites in this study and the cumulative nature of the samples, a formal analysis such as regression or a sign test is not appropriate to test for an increase over time. However, the goal of this approach was to simply determine if a trend may exist in order to inform future research agendas.

Results

We analyzed samples from 233 black-backed woodpeckers across North America (Table 1). The nine loci were highly variable, conformed to Hardy-Weinberg proportions, and were not in gametic disequilibrium [8]. Expected heterozygosity ($H_{\rm E}$) ranged from 0.48–0.61, allelic richness ($A_{\rm R}$) ranged from 3.76–6.67, and $F_{\rm IS}$ ranged from -0.107 to 0.054.

Table 1. The number of individuals included in global spatial autocorrelation analyses and summary statistics of genetic diversity for each location.

Location	N_{female}	N_{male}	H _E	F _{IS}	AR
AB	12	9	0.61	-0.029	6.67
MSLA	22	27	0.57	0.018	5.86
GL	23	24	0.57	-0.050	5.94
OR	12	17	0.57	0.054	5.33
EC	20	32	0.59	-0.014	6.09
SD	11	10	0.48	-0.107	3.76
ID	6	8	0.57	-0.065	5.73

GL: Glacier National Park, Montana; MSLA: Missoula, Montana; OR: Silver Lake, Oregon; EC: Eastern Canada, Québec Grands Jardins Park; SD: Black Hills, South Dakota; ID: central Idaho; AB: Jasper National Park, Alberta; N_{female}: number of females; N_{male}: number of males;; H_E: expected heterozygosity; F_{IS}: inbreeding coefficient [45]; AR: allelic richness.

doi:10.1371/journal.pone.0067248.t001

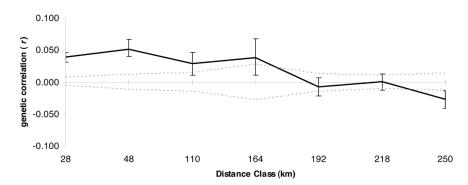
We used global spatial autocorrelation (GSA) analysis to estimate fine-scale genetic structure. Black-backed woodpeckers displayed significantly positive genetic correlation (r) values in distance classes up to 164 km (Figure 1a, Table S1 in Supporting Information). We tested for sex-biased dispersal patterns by performing GSA analyses on males and females separately and performed a heterogeneity test between the correlograms to determine if they were significantly different from each other. Male and females showed significantly different patterns of genetic correlation (P=0.01), with females having significantly positive r-values at larger distance classes than males (Figure 1b, Table S1 in Supporting Information).

We performed 2D local spatial autocorrelation (LSA) on samples in eight burned areas. All of the burned areas contained at least one individual with significantly positive *lr*-values based on a one-tailed test and higher than expected clusters of relatedness (Table 2), and most of the sites contained three or more individuals with significantly positive *lr*-values. We calculated mean genetic relatedness in seven burned areas; ID was not included as samples were not collected in multiple years. Mean relatedness was negative when calculated for all individuals in this analysis (-0.003) and values tended to be small but significant within burned areas (0.003–0.038; Figure 2). Most sites (five of seven) had a mean relatedness larger than would be expected by chance and all sites had a larger genetic relatedness than mean relatedness overall (Figure 2). Additionally, genetic relatedness increased over time in six of the seven burned areas (Figure 3).

Discussion

Our goal was to test if a disturbance-dependent specialist can accrue significant fine-scale genetic structure in the limited period of time that their natal habitat persists, despite displaying near panmixia over extremely large spatial scales. Frequent colonization events combined with a high rate of population turnover usually leads to a lack of genetic structure among subpopulations [37]. In a concurrent study, we found a lack of large-scale genetic structure in black-backed woodpeckers at extremely large spatial scales [8]. Specifically, we did not detect any signal of isolation by distance across their entire range (Figure 4). Genetic differentiation among sites within the boreal forest population was negligible ($F_{\rm ST}$ <0.02, Figure 4) even at maximal distances (3500 km+) indicating the boreal forest population is essentially panmictic [38,8]. Yet we

Sexes combined



Sexes separate

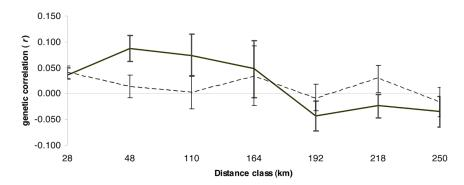


Figure 1. Global spatial autocorrelation at variable distance classes. Correlogram plots based on global spatial autocorrelation analyses conducted with variable distance classes. The y-axis is the genetic correlation coefficient (r) and the x-axis is the distance class (km). (a) both sexes combined; confidence intervals (95%) were calculated using bootstrapping (error bars) and permutation tests (dashed lines), (b) female (solid line) and male (dashed line); confidence intervals (95%) were calculated using bootstrapping (error bars). doi:10.1371/journal.pone.0067248.g001

detected a signal of fine-scale genetic structure based on both estimates of spatial autocorrelation and genetic relatedness despite the highly ephemeral nature of the habitat patches these woodpeckers were occupying. Fine-scale genetic structure due to an individual's limited dispersal distance can exist despite high gene flow across large spatial scales [39]. However, limited dispersal usually results in a signal of isolation by distance at larger spatial scales [40]. This discrepancy is likely due to frequent

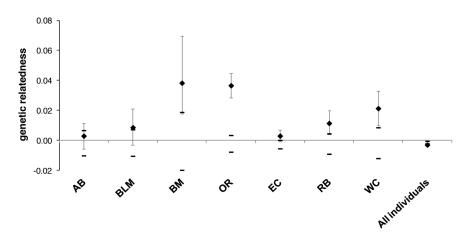


Figure 2. Genetic relatedness within burned patches. Estimates of mean genetic relatedness within each burned area with at least 10 individuals sampled (see Table 2 for location descriptions) and mean relatedness for all individuals combined. The 95% confidence intervals are based on both bootstrapping (error bars surrounding estimates) and permutations (error bars surrounding null expectation of 0). doi:10.1371/journal.pone.0067248.g002

Table 2. The number of individuals included (N) in 2D LSA for each burned area: AB: Jasper National Park, Alberta; BLM: Black Mountain fire near Missoula, MT; BM: Boles Meadow fire near Missoula, MT; RB: Robert fire within Glacier National Park, MT; WC: Wedge Canyon fire within Glacier National Park, MT; ID: central Idaho; OR: Silver Lake, Oregon; EC: Eastern Canada, Québec Grands Jardins Park; the percent of individuals that had significant genetic clusters surrounding them, including the range of significance values and local genetic autocorrelation values (*Ir*).

Location	N	N significant	% significant	P-value range	<i>lr</i> range
AB	21	3	14	0.005-0.011	0.20-0.24
BLM	21	5	24	0.003-0.026	0.17-0.25
ВМ	11	5	45	0.003-0.045	0.15-0.24
OR	29	4	14	0.002-0.02	0.17-0.26
EC	49	5	10	0.003-0.041	0.14-0.27
RB	24	1	4	0.018	0.18
WC	16	3	19	0.004-0.032	0.16-0.25
ID	10	1	10	0.041	0.14

doi:10.1371/journal.pone.0067248.t002

colonization of patches by birds from multiple source populations causing a mixing of genotypes over time resulting in a similarity in allele frequencies [41]. The individual-based analyses presented in this study were able to tease out temporal patterns in fine-scale genetic structure over a short time scale resulting from individual behavior.

What can fine-scale Structure tell us about Avian Dispersal Behavior?

A significant positive genetic correlation among individuals is expected when dispersal is limited [12,30]. Peakall et al. [32] found that the scale at which positive genetic correlation persists in bush rats matched demographic data on dispersal distance. In birds, two studies have evaluated the usefulness of spatial autocorrelation techniques in assessing dispersal patterns by comparing demographic data to correlograms based on individually based genetic data [30,42]. These studies found a high level of concurrence between data sets. Black-backed woodpeckers displayed positive genetic structure at a fairly large spatial scale (164 km); however this distance is not nearly far enough to create the panmictic genetic signature observed across the boreal forest (Figure 4).

The presence of genetic structure at this finer scale suggests that a mechanism other than long-distance dispersal is responsible for the lack of structure at the larger scale and may provide general information on the spatial scale of the genetic neighborhood [12]. On average, the scale of the genetic neighborhood for blackbacked woodpeckers appears to be between 164-192 km, a pattern likely driven mainly by limited dispersal in females. Blackbacked woodpeckers likely disperse multiple times during their lifespan as burned patches are optimal habitat for three to five years and these woodpeckers can live at least eight years [15]. The fine-scale structure detected by genetic autocorrelation is likely due to individual bird's behavior when dispersing to exploit newly created habitat patches, and therefore it is not surprising to detect 'fine-scale' spatial structure at a somewhat larger scale than small passerines such as fairy wrens [30]. However, given the dynamic nature of fire regimes, a genetic neighborhood of only 164 km suggests female birds, on average, locate optimal habitat within fairly close proximity to where they were born as opposed to dispersing unlimited distances to locate optimal habitat. This has implications for the management of burned forests as managers

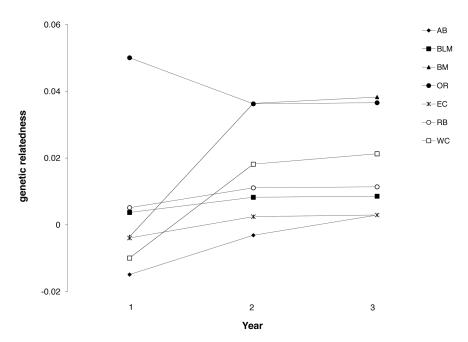


Figure 3. Temporal trends in genetic relatedness. Estimates of mean genetic relatedness within each burned area during the first, second and third year of sampling. Second and third years represent cumulative estimates of relatedness, that is, samples in year two include samples from both year one and year two. doi:10.1371/journal.pone.0067248.q003

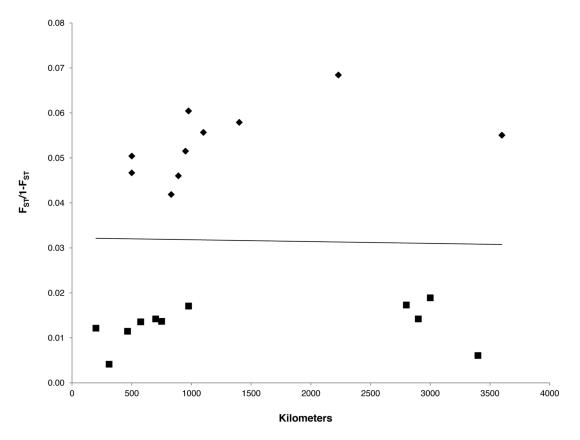


Figure 4. Large-scale genetic structure among sampling locations. A scatterplot of genetic distance versus geographic distance with a regression line showing the lack of a correlation between the two parameters (P = 0.30; Mantel test). Genetic distance was based on pairwise estimates of $F_{ST}/1$ - F_{ST} among all seven sampling locations: Alberta (AB), Missoula (MSLA), Glacier (GL), Oregon (OR), Eastern Canada (EC), South Dakota (SD), and Idaho (ID). Geographic distances were calculated as the straight-line distance from the center of each sampling location. Pairwise estimates between locations within the boreal forest (AB, MSLA, GL, EC, ID) are represented with squares; pairwise estimates involving at least one location outside the boreal forest (OR, SD) are represented with diamonds. doi:10.1371/journal.pone.0067248.q004

need to be aware of the spatial and temporal context of habitat when making decisions regarding salvage logging and prescribed burning. This will become an increasingly important and difficult challenge as land use changes, such as timber harvest and fire suppression, combine with the effects of climate change.

When sex-biased dispersal is present, fine-scale structure may be due to restricted dispersal in only one sex even though fine-scale structure is observed when the sexes are pooled. When examined alone, only the sex with restricted dispersal will display fine-scale structure and the sex that disperses will typically show either a lack of fine-scale structure or markedly less fine-scale structure relative to the sex with restricted dispersal [34,42]. Black-backed woodpeckers had a clear signal of male-biased dispersal. When females are examined alone, there was a positive genetic correlation up to 48-110 km indicating positive genetic structure at a spatial scale greater than the burned patches occupied by birds. Males had a positive genetic correlation in the smallest distance class only, which reflects patterns within burned patches. This signal is likely due to delayed dispersal of juvenile males as opposed to differences in dispersal distance once birds leave their initial natal burned patch to colonize a newly burned area.

Male-biased dispersal in black-backed woodpeckers is concurrent with the differences in behavior detected at the large scale, where female black-backed woodpeckers appeared to respond differently to crossing gaps outside the boreal forest [8]. Sex-biased dispersal has been proposed as a mechanism to avoid inbreeding

and is usually female-biased in birds [13]. Both sexes must frequently colonize new habitat patches given the short duration that burned patches are optimal habitat, therefore it is surprising to find sex-biased dispersal at all. Despite the relatively large scale of the genetic neighborhood (≈ 150 km), there may be very few recently burned patches of forest within that distance from an aging patch thereby retaining the need for sex-biased dispersal as an inbreeding avoidance mechanism. Additionally, males may benefit from exploring larger distances and encountering more potential habitat patches which may result in acquiring higher quality territories.

Can Fine-scale Genetic Structure Inform Population (or Source) Dynamics?

We wanted to test whether delayed juvenile dispersal potentially accounts for the fine-scale genetic signature. Nappi and Drapeau [17] suggest that regions with high fire frequency can serve as 'regional sources' for areas with lower fire frequency. In particular, juvenile survival may be markedly higher if juveniles delay dispersal and remain near their natal territory while the habitat patch has plentiful resources. We predicted that juveniles would delay dispersal to exploit habitat that is high in food and nesting resources and thus we would see genetic clusters within burned areas as evidenced by the 2D LSA analysis, and an increase of genetic relatedness (r) compared to the population overall that appears to increase through time. This prediction was largely

supported with all eight burned areas showing a relatively large number of genetic clusters with strong signals of genetic correlation (Table 2), and patterns of genetic relatedness that were higher within burned patches compared to the average among all individuals (Figure 2) and a strong trend of increased relatedness over time (Figure 3). The majority of the increase in genetic relatedness appeared to occur between the first and second year of sampling with smaller increases observed when a third year of samples was added to the analysis. This signal could be due to unrelated birds colonizing areas so a marked increase occurs when related juveniles remain in the burned patch and the addition of more related juveniles in third year results in a comparatively smaller increase in relatedness.

Although this is a short time scale to assess changes in structure, Nussey et al. [43] found spatial genetic structure can change rapidly through time as a result of changes in population size and decreasing polygyny in red deer (Cervus elaphus). Black-backed woodpeckers did show evidence of increased genetic relatedness over time in 86% of the burned areas sampled (Figure 3). The higher than expected genetic relatedness within patches that appears to accumulate temporally supports the hypothesis that juveniles stay near their natal territory while postfire habitat has plentiful resources [17,18,22]. Additional anecdotal support includes a black-backed woodpecker banded as a nestling that was documented breeding in the same wildfire the following season. It appears juvenile dispersal may be delayed, which likely increases juvenile survival, and helps to explain how burned areas act as source habitat. These results highlight the importance of temporal change in genetic structure over short time periods [43] and illustrate how temporal variation in genetic structure can provide insights into demographic processes.

Early postfire habitat may provide source habitat for some woodpecker species because abundance is higher in burned areas versus unburned areas for species that occupy both habitat types [22] and may provide emigrants. We found female black-backed woodpeckers likely disperse less than 110 km, providing the first details on the spatial scale that these burned areas may act as a source, which is well above the average distance between the closest fire events (38.5 km) happening within successive years in the eastern boreal forest of Canada [44]. Hence, in this part of its range, the long-term persistence of black-backed woodpeckers in the landscape is likely ensured by the connectivity of wildfires.

Disturbance-dependent species have evolved with a natural mosaic of shifting habitat patches. The dynamic nature of

References

- Hanski IA, Gaggiotti OE (2004) Ecology, genetics and evolution of metapopulations. Burlington: Academic Press.
- Snäll T, Ribeiro PJ, Rydin H (2003) Spatial occurrence and colonisations in patch-tracking metapopulations: local conditions versus dispersal. Oikos 103: 566–578.
- Thomas CD (1994) Extinction, colonization, and metapopulations: environmental tracking by rare species. Conservation Biology 8: 373–379.
- Harrison S, Taylor AD (1997) Empirical evidence for metapopulation dynamics. Metapopulation biology, ecology, genetics, and evolution. San Diego: Academic Press. 27–42.
- Wade MJ, McCauley DE (1988) Extinction and recolonization: their effects on the genetic differentiation of local populations. Evolution 42: 995–1005.
- Whitlock MC, McCauley DE (1990) Some population genetic consequences of colony formation and extinction: genetic correlations within founding groups. Evolution 44: 1717–1724.
- Giles BE, Goudet J (1997) Genetic differentiation in Silene dioica metapopulations: estimation of spatiotemporal effects in a successional plant species. The American Naturalist 149: 507–526.
- Pierson JC, Allendorf FW, Saab V, Drapeau P, Schwartz MK (2010) Do male and female black-backed woodpeckers respond differently to gaps in habitat? Evolutionary Applications 3: 263–278.

ephemeral habitats makes it challenging to understand habitat connectivity and resulting metapopulation dynamics. Our results indicate that disturbance-dependent species that outlive their ephemeral patches can accrue significant fine-scale spatial structure despite a lack of genetic structure at larger spatial scales.

Supporting Information

Figure S1 A map of the United States and Canada showing the hierarchical sampling design including (a) the location of the seven broad-scale study sites: AB: Jasper National Park, Alberta; MSLA: Missoula, Montana; GL: Glacier National Park, Montana; OR: Silver Lake, Oregon; EC: Eastern Canada, Québec Grands Jardins Park; SD: Black Hills, South Dakota; ID: central Idaho; and (b) the two study sites within western Montana that each have three areas that burned in 2003: Missoula – BLM: Black Mountain fire; BM: Boles Meadow fire; FC: Fish Creek fire and Glacier National Park – WC: Wedge Canyon fire; RB: Robert fire; TR: Trapper fire.

(TIF)

Table S1 Results from a one-tailed test for positive genetic autocorrelation (r), which is expected when there is limited dispersal, for both sexes, then for males and females separately. The number of pairwise comparisons (N) per distance class (km), estimated genetic correlation for each distance class (r), and the probability the estimated r is greater than expected based on 1000 permutations (P); significant values are indicated in bold. (DOCX)

Acknowledgments

We would like to thank Rod Peakall, Jason Bragg, Sam Banks and an anonymous reviewer for providing helpful comments and technical advice. We thank Shawna Pelech for the Alberta samples.

Author Contributions

Conceived and designed the experiments: JP MKS FWA. Performed the experiments: JP. Analyzed the data: JP. Contributed reagents/materials/analysis tools: JP PD. Wrote the paper: JP. Provided intellectual contributions to analysis: MKS FWA. Provided intellectual feedback on the manuscript: MKS FWA PD.

- Shanahan DF, Possingham HP, Riginos C (2011) Models based on individual level movement predict spatial patterns of genetic relatedness for two Australian forest birds. Landscape Ecology 26: 137–148.
- Ortego J, García-Navas V, Ferrer ES, Sanz JJ (2011) Genetic structure reflects natal dispersal movements at different spatial scales in the blue tit, Cyanistes caeruleus. Animal Behaviour 82: 131–137.
- Méndez M, Tella JL, Godoy JA (2011) Restricted gene flow and genetic drift in recently fragmented populations of an endangered steppe bird. Biological Conservation 144: 2615–2622.
- Lee J, Jang BS, Dawson DA, Burke T, Hatchwell BJ (2009) Fine-scale genetic structure and its consequence in breeding aggregations of a passerine bird. Molecular ecology 18: 2728–2739.
- 13. Greenwood P (1980) Mating systems, philopatry, and dispersal in birds and mammals. Animal Behaviour 28: 1140–1162.
- Brawn J, Robinson SK, Thompson FR (2001) The role of disturbance in the ecology and conservation of birds. Annual Review of Ecology and Systematics 32: 251–276.
- Dixon RD, Saab VA (2000) Black-backed woodpecker (Picoides arcticus). The Birds of North America 509.
- 16. Hutto RL (2008) The ecological importance of severe wildfires: some like it hot. Ecological Applications 18: 1827–1834.

- Nappi A, Drapeau P (2009) Reproductive success of the black-backed woodpecker (*Picoides arcticus*) in burned boreal forests: Are burns source habitats? Biological Conservation 142: 1381–1391.
- Murphy EC, Lehnhausen WA (1998) Density and foraging ecology of woodpeckers following a stand-replacement fire. The Journal of wildlife management: 1359–1372.
- Saab VA, Russell RE, Dudley JG (2007) Nest densities of cavity-nesting birds in relation to postfire salvage logging and time since wildfire. The Condor 109: 97– 108.
- Vierling KT, Lentile LB, Nielsen-Pincuss N (2008) Preburn characteristics and woodpecker use of burned coniferous forests. The Journal of Wildlife Management 72: 422–427.
- Bonnot TW, Rumble MA, Millspaugh MA (2008) Nest success of black-backed woodpeckers in forests with mountain pine beetle outbreaks in the Black Hills, South Dakota. The Condor 110: 450–457.
- Hutto RL (1995) Composition of bird communities following stand-replacement fires in northern Rocky Mountain (U.S.A.) conifer forests. Conservation Biology 9: 1041–1058.
- Schwartz MK, Mills LS, McKelvey KS, Allendorf FW (2002) DNA reveals high dispersal synchronizing the population dynamics of Canada lynx. Nature 415: 520–522.
- Vila M, Robles H, Olea PP, Baglione V (2008) Isolation and characterization of 12 microsatellite markers in the middle-spotted woodpecker (*Dendrocopos medius*). Molecular Ecology Resources 8: 415–417.
- Ellegren H, Carlson A, Stenberg I (1999) Genetic Structure and Variability of White-Backed Woodpecker (*Dendrocopos Leucotos*) Populations in Northern Europe. Hereditas 130: 291–299.
- Ellegren H (1992) Polymerase-chain-reaction (PCR) analysis of microsatellites: a new approach to studies of genetic relationships in birds. The Auk: 886–895.
- Piertney SB, Marquiss M, Summers R (1998) Characterization of tetranucleotide microsatellite markers in the Scottish crossbill (*Loxia scotica*). Molecular Ecology 7: 1247–1263.
- Lewis PO, Zaykin Z (2001) Genetic Data Analysis: Computer program for the analysis of allelic data. Available: http://lewis.eeb.uconn.edu/lewishome/ software.html.
- Smouse PE, Peakall R (1999) Spatial autocorrelation analysis of individual multiallele and multilocus genetic structure. Heredity 82: 561–573.
- Double MC, Peakall R, Beck NR, Cockburn A (2005) Dispersal, philopatry, and infidelity: dissecting local genetic structure in superb fairy-wrens (*Malurus cyaneus*). Evolution 59: 625–635.

- Smouse PE, Peakall R (2006) Genalex 6: genetic analysis in Excel. Population genetic software for teaching and research. Molecular Ecology Notes 6: 288– 295.
- Peakall R, Ruibal M, Lindenmayer DB (2003) Spatial autocorrelation analysis
 offers new insights into gene flow in the Australian bush rat, Rattus fuscipes.
 Evolution 57: 1182–1195.
- Beck NR, Peakall R, Heinsohn R (2008) Social constraint and an absence of sexbiased dispersal drive fine-scale genetic structure in white-winged choughs. Molecular Ecology 17: 4346–4358.
- Banks SC, Peakall R (2012) Genetic spatial autocorrelation can readily detect sex-biased dispersal. Molecular ecology 21: 2092–2105.
- Smouse PE, Peakall R, Gonzales E (2008) A heterogeneity test for fine-scale genetic structure. Molecular Ecology 17: 3389–3400.
- Lynch M, Ritland K (1999) Estimation of pairwise relatedness with molecular markers. Genetics 152: 1753–1766.
- Gaggiotti OE (1996) Population genetic models of source-sink metapopulations. Theoretical Population Biology 50: 178–208.
- Lowe WH, Allendorf FW (2010) What can genetics tell us about population connectivity? Molecular Ecology 19: 3038–3051.
- Lecomte N, Gauthier G, Giroux J-F, Milot E, Bernatchez L (2009) Tug of war between continental gene flow and rearing site philopatry in a migratory bird: the sex-biased dispersal paradigm reconsidered. Molecular Ecology 18: 593

 –602.
- 40. Wright S (1943) Isolation by distance. Genetics 28: 114.
- Pierson JC (2009) Genetic population structure and dispersal of two North American woodpeckers in ephemeral habitats. [Doctoral Dissertation]. The University of Montana. Available: http://etd.lib.umt.edu/theses/available/etd-03102010-112754/.
- Temple HJ, Hoffman JI, Amos W (2006) Dispersal, philopatry and intergroup relatedness: fine-scale genetic structure in the white-breasted thrasher, Ramphocinclus brachyurus. Molecular Ecology 15: 3449–3458.
- Nussey DH, Coltman DW, Coulson T, Kruuk LEB, Donald A, et al. (2005)
 Rapidly declining fine-scale spatial genetic structure in female red deer.
 Molecular Ecology 14: 3395–3405.
- Saint-Germain M, Drapeau P, Buddle C (2008) Persistence of pyrophilous insects in fire-driven boreal forests: population dynamics in burned and unburned habitats. Diversity and Distributions 14: 713–720.
- Weir BS, Cockerham CC (1984) Estimating F-statistics for the analysis of population structure. Evolution 38: 1358–1370.